

## Infrastructure Rehabilitation

# **Short to Medium Term Plan**

**Final Report** 

12 July 2005



## Infrastructure Rehabilitation Short to Medium Term Plan Final

#### Issue and Revision Record

Rev	Date	Originator	Checker	Approver	Description
A	June2005	Andrew Kirby	Bob Goodyear	Richard Cullen	First Draft
В	12 July 2005	Andrew Kirby	Bob Goodyear	Richard Cullen	Final

This document has been prepared for the titled project or named part thereof and should not be relied upon or used for any other project without an independent check being carried out as to its suitability and prior written authority of Mott MacDonald being obtained. Mott MacDonald accepts no responsibility or liability for the consequence of this document being used for a purpose other than the purposes for which it was commissioned. Any person using or relying on the document for such other purpose agrees, and will by such use or reliance be taken to confirm his agreement to indemnify Mott MacDonald for all loss or damage resulting therefrom. Mott MacDonald accepts no responsibility or liability for this document to any party other than the person by whom it was commissioned.

To the extent that this report is based on information supplied by other parties, Mott MacDonald accepts no liability for any loss or damage suffered by the client, whether contractual or tortious, stemming from any conclusions based on data supplied by parties other than Mott MacDonald and used by Mott MacDonald in preparing this report.

List	t of Contents	Page
Chaj	pters and Appendices	
1	Introduction	1-1
2	The Need for Infrastructure Rehabilitation	2-1
3	Aims and Objectives	3-1
4	The Benefits	4-1
5	Short and Medium Term Rehabilitation Programme	5-1
6	Institutional Arrangements	6-1
7	Programme	7-1
8	Funding	8-1
9	Risks and Constraints	9-1
10	Recommendations	10-1
Refe	rences	1
Appe	endix A Programme Packages	A-3
	Package Nr 01: Boerasirie Conservancy Improved Flood Control Measures	A-4
	Package Nr 02: East Demerara Conservancy Improvements	A-12
	Package Nr 03: Georgetown Urban Drainage Improvements	A-17
	Packages Nr 4 to 8: Regions 2, 3, 4, 5 and 6 Drainage Improvement Project	A-20
	Package Nr 9: Conservancy Maintenance Equipment Contract	A-25
	Package Nr 10: Infrastructure Rehabilitation Unit	A-26
	Package Nr 11: Boerasirie Water Conservancy Dam and Flood Relief Design & Sup A-28	ervision
	Package Nr 12: Design of East Demerara Conservancy Improvements	A-33
	Package Nr 13: Design of Georgetown Urban Drainage Improvements	A-41
	Package Nr 14: Regions 2 to 6 Drainage Rehabilitation Design & Supervision	A-44
	Package Nr 15: Equipment for Water Conservancy Monitoring and Management	A-46
Appe	endix B Location Plans	B-1

#### 1 Introduction

During January 2005 extremely heavy and prolonged rainfall in the coastal regions of Guyana, particularly in Regions 3, 4 (including Georgetown) and 5 led to widespread flooding. The government declared these areas to be disaster areas. In Region 3, 41 % of the population was severely affected in Region 4, 71 % of the population was severely affected, and this amounted to over 270,000 people severely affected [15]. Accounts of the events of January 2005 have been described elsewhere and do not need re-iteration here. Suffice to say the floods of January 2005 were the worst on record and will be remembered by those affected for a long time to come.

The emergency galvanised the government and international donors to mobilise funds for emergency works. The emergency works sought to repair damaged drainage infrastructure and to carry out as much rehabilitation of key drainage infrastructure as possible within the time and funds available before the next rainy season. A Task Force for Infrastructure Rehabilitation (TFIR) was set up, tasked with managing and procuring the Emergency Works.

A time limit of 15 July 2005 was set by government for undertaking Emergency Works and for the work of the Task Force. The majority of the G\$ 800 M originally allocated for Emergency Works and a further G\$ 150 M subsequently approved for Immediate Works is currently being expended carrying out emergency works. The scale of Works achieved in a very limited time and their successful management means that the implementation of the Emergency Works is considered by government, donors and the Task Force to have been a success. The model of co-operation and organisation used is being held up as good practice.

However, there remain many high priority works which could not be undertaken due to the limited time and budget. In addition flood control and drainage systems continue to be in a state of serious disrepair requiring a coherent and targeted rehabilitation strategy. Hence this report has been prepared to consider rehabilitation needs in the short, medium and long term and to set out a rehabilitation programme.

The report is a "discussion paper" to highlight the need for continued action after the Emergency and to identify the scope, cost and timescale of the rehabilitation programme needed. It also raises institutional issues that need addressing for the programme to success in the long term. It aims to develop consensus within government of the need for rehabilitation and to act as a discussion document for negotiations with donors.

This report does not cover the medium term needs for disaster preparedness planning, though this remains a high priority to ensure the country can respond better to future floods.

Details of the proposed programme of Works, Goods and Services are set out in Appendix A.

#### 2 The Need for Infrastructure Rehabilitation

#### The Need for Targeted Investment in the Drainage Systems along the coast

There has been a gradual deterioration in the drainage systems along the coast over many years along with only limited works to improve their condition. Key drainage structures such as pump stations and outfall sluice have reached the end of their life and significant rehabilitation and replacement is required.

Drainage systems were designed for agricultural standards of drainage and have not been expanded significantly to cope with the increased needs of the expanding settlements along the public road. These settlements are often located on lower lying land between the coast and backlands. The agricultural sector comprises about 35 % of GDP. Protection of this part of the economy from serious disruption and loss is therefore required.

Inadequacies in the drainage system are evident at macro scale – in terms of main drains and outfall structures and at a micro-drainage scale in communities. Without investment in a medium term programme of rehabilitation there will be a continued cycle of deterioration. The situation will worsen and flooding will become more frequent and more extensive.

#### The Need for Major Works on the East Demerara Conservancy Dam

Serious defects in the condition of the East Demerara Water Conservancy Dam (EDWC) have been known about for over 40 years [5] and have been confirmed by inspections in 2005 [2]. Failure of the dams in January 2005 was only avoided by extreme good fortune and the hard work of emergency workers and volunteers. However significant overtopping did occur. Comparison of flood levels with a crest level survey undertaken by the Land and Surveys Commission in 2005 suggests that 10 % of the length of the dam was overtopped [1]. It is a matter of extreme good fortune that such overtopping did not result in a major breach. Unless works are carried out to remedy these defects in the medium term Guyana may not be so lucky next time.

The January 2005 flood highlighted the need for rehabilitation of the conservancy dam to an acceptable minimum standard. The UNDAC report [14] graphically highlighted the consequences by noting that release of the water stored in the EDWC would cover the whole area between Georgetown and the Mahaica River to a depth of 2 feet.

Other than its low crest level the East Demerara Conservancy dam is known to be in a very poor structural condition. This is confirmed by inspections carried out by Mr Chris Wagner, Dams Specialist to the TFIR [2] and recent inspections have confirmed significant longitudinal cracking, slumps and slippages. Its poor condition has been known for many years, e.g. from the 1960's:"flood control of the EDWC continues to be an anxiety", "obsolescent Conservancy", [5] Raising of the dam at that time was considered but rejected as one of "doubtful technical and economic feasibility".

The length of dam between Non Pareil and Flagstaff is in a significantly worse condition than the rest of the dam and remedial works are hampered by deep borrow trenches on both sides of the dam and the weak pegasse foundations. Because of this suitable remedial works along its existing alignment are of dubious technical feasibility hence the possibility of realigning that section of dam has been suggested either immediately downstream of the dam or along the line of the crown dam [2]. The feasibility of the different options requires urgent investigation.

The dam currently has little or no freeboard during floods and has insufficient capacity during droughts. The East Demerara Water Conservancy Dam has major national significance. It provides water supply to Georgetown, it provides flood protection to a significant proportion of the population and provides water for irrigation and navigation for agricultural production in Region 4, including Guysuco estates, which forms a major part of the national economy. A dam of such significance should meet international safety standards. What that safety standard should be is a matter of discussion and consideration. However, an indicative acceptable international safety standard is that the dam should be safe in the event of a 10,000 year flood and have adequate freeboard [17]. Even following the recent Emergency Works which have improved the situation, the dam still currently has inadequate freeboard in the event of a flood of less than 100 years. Of equal concern is its very low stability and poor condition. In summary:

"The present Conservancy dam does not meet internationally recognised standards with respect to safety of impounding reservoirs....the risks they pose in the event of failure are considerable...potential risk to life, major economic disruption and loss of primary existing source of domestic water supply" [2]

Major works are therefore required to improve the ability of the dam and its relief structures to pass flood flows in order to avoid the current significant risk of loss of life and widespread economic impact that failure of the dam would cause.

#### The Need for Significant Works on the Boerasirie Water Conservancy Dam

In the January 2005 floods the Boerasirie Water Conservancy Dam was not breached. However overtopping to a shallow depth did occur primarily along low areas of the north east dam between Leonora and Naamryck and it is a matter of extreme good fortune that such overtopping did not result in a major breach. These areas are known to be low and have experienced overtopping during floods in recent years. As in 2005, this overtopping fortunately did not cause breaching. At its lowest point the dam crest is reported to be only 60 mm above the crest level of its main relief structure. Such a small freeboard means that there is no real margin of safety. The January 2005 flood highlighted the need for rehabilitation of the conservancy dam to an acceptable minimum standard.

It is generally acknowledged to be in a reasonable structural condition. Therefore the main concern is its height in relation to flood water levels.

Like the East Demerara Conservancy Dam, the Boerasirie Water Conservancy Dam has major national significance, though it has a lower public profile. It provides flood protection to a significant proportion of the population in Region 3, it provides water for irrigation and navigation for agricultural production in Region 3, including Guysuco estates, which forms a major part of the national economy and provides some water supply. A dam of such significance should meet the same international safety standards as the East Demerara Water Conservancy Dam, described above. However it too has inadequate freeboard in the event of a flood of less than 100 years.

Major works are therefore required to improve the ability of the dam and its relief structures to pass flood flows in order to avoid the current significant risk of loss of life and widespread economic impact that failure of the dam would cause.

#### The Need for Significant Works to Georgetown City Drainage

Georgetown has expanded significantly over the last 20 years or more. However there has not been an associated expansion in its drainage capacity. Instead there has been a deterioration in its capacity. The January 2005 floods caused widespread flooding to Georgetown with many properties flooded, roads were under water, many government offices and businesses were forced to close and many residents had to leave their houses. During January 2005 it was estimated that the drainage system was functioning at only 60 % capacity [13].

The condition of the drainage system is in a state of disrepair. Outfall sluices are in a poor condition or inoperable, pump stations have reached the end of their life, drains are overgrown, silted and obstructed with refuse, culverts are blocked, drains have been filled in, reserves along drains have been occupied making access for cleaning impossible, etc.

Inadequacies in Georgetown's drainage system are evident at macro scale – in terms of its main drains and outfall structures and at a micro-drainage scale in street and alleyside drains. Without investment in Georgetown's Drainage System as part of the medium term programme of rehabilitation there will be a continued cycle of deterioration. The situation will worsen and flooding will become more frequent and more extensive.

There is no doubt that significant works are required to bring the drainage system back to its design capacity and beyond that there is a clear need to invest significantly in improving the system in the medium to long term to cope with the increased drainage needs of Georgetown. For such infrastructure improvement to be worthwhile will require institutional strengthening of the Engineer's department; commitment by the Government to adequately fund management, operation and maintenance of the system; education of the population of the need to keep drains clear.

#### 3 Aims and Objectives

The aim of the rehabilitation programme is to reduce the risk and consequences of fluvial flooding in Guyana in order to reduce the risk of loss of life, to reduce the impact on people's health, to improve their well-being, to alleviate poverty, to reduce financial loss to people and businesses and to reduce economic loss to the country.

The long term objectives of the programme are:

- to have functioning and sustainable drainage and flood control systems;
- to have those systems in an improved condition so that they can be effectively maintained and operated by those responsible for the systems;
- to have drainage and flood control systems of an appropriate standard that reflects the economic and other benefits of the areas served by those systems.

The nature of drainage and flood control means that unlike some other types infrastructure there is not a clear end-point when it can be considered completed e.g. with the opening of an airport/hospital/cricket ground. Instead the systems can always be incrementally improved to provide a greater standard of protection against floods or a greater drainage capacity. For this reason it will be important early on in the programme to identify the drainage standards achievable within the medium and long term programmes and to work towards a consistent drainage standard.

The specific objectives of the medium term rehabilitation programme are:

- a) Improve the safety of the East Demerara Conservancy Dam to a standard (10,000 year or similar) commensurate with the risk of loss of life and major economic consequences were it to fail
- b) Improve the safety of the Boerasirie Conservancy Dam to a standard (10,000 year or similar) commensurate with the risk of loss of life and major economic consequences were it to fail
- c) Improve the drainage systems in the coastal areas of Regions 2, 3, 4, 5 and 6 to an acceptable minimum standard
- d) Improve the drainage in Georgetown to an acceptable minimum standard appropriate to its position as the business, financial and administrative centre of the country

#### 4 The Benefits

There are at least three main types of benefit arising from the proposed package of drainage and flood control measures – economic, social and health. These benefits can be summarised as:

- reduced risk of loss of life to people and livestock
- reduced risk of flood damage to agricultural land
- reduced risk of flood damage to infrastructure (roads, D&I systems, power, telephone, water supply, sewage, hospitals, schools etc)
- reduced risk of flood damage to residential property and contents
- reduced risk of damage to businesses
- reduced risk of health problems arising from flooding
- poverty alleviation
- increased well-being: confidence to live, work and enjoy life
- increased confidence to invest in the country

Studies of the impact of flooding elsewhere in the world have generally recognised that flooding affects the poor to a greater extent than the rest of the population, and there is no reason to believe that Guyana is any different:

"Floods target the poor"

International Federation of the Red Cross and Red Crescent Societies

The reasons are varied but include: the poor tend to live on lower quality land which is more flood-prone, the poor have fewer resources available to reduce the impact of flood damage, fewer resources to cope afterwards to recover from flooding, are more likely to suffer flood induced ill health and have less access to healthcare. It particularly affects the Poor's health, housing employment, livelihood and food security. One of the long term benefits of improved drainage will therefore be poverty reduction which ties in with Guyana's Poverty Reduction Strategy as well as the focus of donor objectives. The recent Poverty Reduction Strategy Progress Report [10] noted the risks that Guyana's fragile infrastructure posed to long-term sustainable growth and the need for the lessons of January 2005 to be learnt by ensuring medium term investment is carried out with an emphasis on drainage systems and conservancy dams.

ECLAC reported that 34 lives were lost directly from flooding (7 drowned and 27 due to illness) [15] in the January 2005 flood. Studies of the health impact of flooding elsewhere in the world show that such statistics are just the tip of the iceberg in terms of the adverse impact on the health of those affected [16]. Worsening of existing clinical conditions, contracting of new conditions particularly respiratory and gastrointestinal illnesses, increase in stress and mental health problems and greater risk of early death in vulnerable groups have all been noted.

Economic loss due to flooding is difficult to predict and often under-estimated. Local information reported by the IDB Mission [8] suggested that direct losses in agriculture alone were US\$ 47.5 M, rising to \$65 M when both direct and indirect losses are taken into account (10.4% of GDP). Losses in other sectors of the economy considerably increase the total amount of flood loss. ECLAC reported a total of G\$ 83.6 Billion (US\$ 418 M) in direct losses and a further G\$ 9.3 Billion (US\$ 46.5 M) in indirect losses.

Quantification of the economic benefits of the rehabilitation programme is beyond the scope of this report and is difficult without data on damages caused by floods with a range of severity. During preparation of this report a very coarse cost benefit analysis was carried out based on gross assumptions about damages for different floods and the impact of the proposed programme in reducing flood damage. It was hoped that this could be used for illustrative purposes. Though it did indicate robust benefit-cost ratios for a number of realistic scenarios the very wide spread in the possible assumptions at this stage made it impossible to present a technically sound and watertight case of economic feasibility at this stage. It has therefore not been included in this report.

The scale of loss experienced in the January 2005 flood, G\$ 92.9 billion (US\$ 464.5 M) indicates the potential benefits of the medium term rehabilitation programme if such losses can be reduced and limited. The economy and well-being of Guyana for the foreseeable future will be linked to the state of drainage and flood control. Without the medium term rehabilitation programme the scale of loss for a given flood probability will increase year on year as the risk of conservancy dam failure increases and as the drainage systems in Georgetown and the Regions deteriorate further. This will have a long term detrimental impact on the people of Guyana and it's economy. In the long term beyond the immediate impacts of flood damage this can be expected to contribute to:

- abandonment of agricultural land;
- reduction in agricultural production;
- loss of inward investment
- migration;
- increased poverty;
- increased health problems.

#### 5 Short and Medium Term Rehabilitation Programme

The Short and Medium Term Programme has been divided up into 15 packages: 9 Works Packages, 5 Services Packages and 1 Goods Package. Each package comprises a number of elements of work or sub-projects. The rehabilitation packages cover Regions 2, 3, 4, 5 and 6, Georgetown, the Boerasirie Water Conservancy and the East Demerara Water Conservancy. The fifteen packages are:

**Table 5.1: Works Packages** 

Works Pack	Works Packages						
1	Boerasirie Water Conservancy Flood Relief Works						
2	East Demerara Water Conservancy Improvement Works						
3	Georgetown Urban Drainage Improvement Works						
4	Region 2 Drainage Improvement Works						
5	Region 3 Drainage Improvement Works						
6	Region 4 Drainage Improvement Works						
7	Region 5 Drainage Improvement Works						
8	Region 6 Drainage Improvement Works						
9	Conservancy Maintenance Equipment Contract						
Services Page	ckages						
10	Infrastructure Rehabilitation Unit						
11	Boerasirie Water Conservancy Dam and Flood Relief Design & Supervision						
12	East Demerara Water Conservancy Dam and Flood Relief Design & Supervision						
13	Georgetown Urban Drainage Design & Supervision						
14	14 Regions 2 to 6 Drainage Rehabilitation Design & Supervision						
Goods Pack	ages						
15	Equipment for Water Conservancy Monitoring and Management						

The programme has been developed from consultation, from information arising during the implementation of the Emergency Works, from the recommendations of specialists investigating the situation following the January 2005 flood: UNDAC, ECLAC, USACE, Dr Wardlaw (flood modelling), Mr Wagner (dams) and from previous studies.

The programme has been divided into Short, medium and Long Term timescales. An explanation of these timescales is given in Chapter 7.

The table below summarises the total cost of Works, Services and Goods in the Short, Medium and Long Term.

#### **Table 5.2: Cost Summary**

	Cost (G\$ M)						
Туре	Short Term	Medium Term	Long Term				
Works	496	5,819	7,370				
Services	296	623	590				
Goods	0	17	0				
Total	792	6,459	7,959				

The packages and their estimated cost are set out in the following tables. Details of the technical scope of each package are given in Appendix A.

## **Summary of Short and Medium Term Programme in Guyanese Dollars**

		Cost (M G\$)			
Package		Short Term	Medium Term	Long Term	
Works					
1 Boerasirie Water Conservancy Flood Relief Works		96	824		
2 East Demerara Water Conservancy Improvement Works		0	2,475		
3 Georgetown Urban Drainage Improvement Works		150	980	1,130	
4 Region 2 Drainage Improvement Works		50	250	801	
5 Region 3 Drainage Improvement Works		50	400	1,297	
6 Region 4 Drainage Improvement Works		50	250	1,616	
7 Region 5 Drainage Improvement Works		50	250	1,108	
8 Region 6 Drainage Improvement Works		50	250	1,418	
9 Conservancy Maintenance Equipment Contract			140		
	sub-total	496	5,819	7,370	
Services					
10 Infrastructure Rehabilitation Unit		82	224	0	
11 Boerasirie Conservancy Dam and Flood Relief Design & Supervision		44	46	0	
12 East Demerara Conservancy Dam and Flood Relief Design & Supervision		75	160	0	
13 Georgetown Urban Drainage Design & Supervision		46	72	90	
14 Regions 2 to 6 Drainage Rehabilitation Design & Supervision		50	123	499	
· · · · · · · · · · · · · · · · · · ·	sub-total	296	624	590	
Goods					
15 Equipment for Water Conservancy Monitoring and Management			17		
	sub-total		17		
Gi	and Total	792	6,460	7,959	

## **Summary of Short and Medium Term Programme in US Dollars**

	Cost (US\$)		
Package	Short Term	Medium Term	Long Term
Works			
1 Boerasirie Water Conservancy Flood Relief Works	480,000	4,120,000	
2 East Demerara Water Conservancy Improvement Works		12,375,000	
3 Georgetown Urban Drainage Improvement Works	750,000	4,900,000	5,650,000
4 Region 2 Drainage Improvement Works	250,000	1,250,000	4,003,100
5 Region 3 Drainage Improvement Works	250,000	2,000,000	6,484,900
6 Region 4 Drainage Improvement Works	250,000	1,250,000	8,082,400
7 Region 5 Drainage Improvement Works	250,000	1,250,000	5,539,900
8 Region 6 Drainage Improvement Works	250,000	1,250,000	7,088,000
9 Conservancy Maintenance Equipment Contract		700,000	
sub-to	tal 2,480,000	29,095,000	36,848,300
Services			
10 Infrastructure Rehabilitation Unit	409,984	1,122,356	
11 Boerasirie Conservancy Dam and Flood Relief Design & Supervision	219,500	230,000	
12 East Demerara Conservancy Dam and Flood Relief Design & Supervision	372,500	797,500	
13 Georgetown Urban Drainage Design & Supervision	230,000	357,500	452,000
14 Regions 2 to 6 Drainage Rehabilitation Design & Supervision	250,000	612,500	2,495,864
sub-to	tal 1,481,984	3,119,856	2,947,864
Goods			
15 Equipment for Water Conservancy Monitoring and Management		83,000	
sub-to	tal	83,000	
Grand To	tal 3,961,984	32,297,856	39,796,164

#### Works

Ir 1 Boerasirie Water Conservancy Flood Relief W	Boerasirie Water Conservancy Flood Relief Works					
Elements	Cost (US\$)	Timescale (months)	Programme	Procurement		
1.1 Raising low dam crest	50,000	2	Short Term	Competitive tendering by local contractors		
1.2 Completion of Patosi Relief Channel	100,000	2	Short Term	Competitive tendering by local contractors		
1.3 Clearing internal waterways Naamryck to Waramia	300,000	4	Short Term	Competitive tendering by local contractors		
1.4 Repair of Naamryck Tail Sluice	30,000	2	Short Term	Tender by local contractors with international fabrication		
1.5 Excavation internal waterways Naamryck to Waramia	2,600,000	18	Medium Term	Competitive tendering by local contractors		
1.6 Flood relief improvements: one or more of:	1,520,000	18	Medium Term			
1.6a Clearing and excavation at 8,000 ft weir						
1.6b Concrete lining at 8,000 ft weir				Competitive tendering by		
1.6c Over-toppable embankments				local/international contractors		
1.6d New relief structure				depending on scope of works		
1.6e Modification of existing structures						
Total	4,600,000	6 + 18				

Summary: Implementation of flood relief measures to improve flood control on the Boerasirie Conservancy to an acceptable standard. Works will include: widening the waterway between Naamryck and Waramia; b) raising of low sections of embankment c) repair of Naamryck Relief Tail Sluice. Works may also include a combination of some of the following: d) improving the hydraulic conditions at the 8,000 ft weir; e) construction of over-toppable embankment sections; e) construction of an additional relief structure; f) modification of other existing structures and channels for relief e.g. the use of Salem, Hubu or Maripa Main Drains or the abandoned sluice at Potosi.

Nr	2	<b>East Demerara Water Conservancy Improver</b>	Location :Region 4			
		Elements	Cost (US\$)	Timescale (months)	Programme	Procurement
	2.1	New Dam: Non Pareil to Flagstaff	10,900,000	24	Medium Term	Competitive tendering by international contractors
		Dam rehabilitation: Nancy to Non Pareil, Flagstaff to Maduni	750,000	12	Medium Term	Include within Package 2.1
	2.3	Construction of MMA Stage III	35,000,000	36	Long Term	Potential alternative to Package 2.1 and 2.2 - to be investigated by feasibility study
	2.4	Reconstruct head regulators	175,000	4	Medium Term	Tender by local contractors with international fabrication
	2.5	New relief structure	550,000	12	Medium Term	Include within Package 2.1
		Total	12,200,000	24		

**Summary**: Implementation of dam improvements and flood relief measures to improve flood control on the East Demerara Conservancy to an acceptable standard commensurate with the risk of loss of life and major economic consequences were it to fail. Works will include: a) replacement of the dam between Non Pareil and Flagstaff; b) construction of additional flood relief structure; c) improvements to other section of the dam where its condition and stability is less than acceptable.

Nr :	3	Georgetown Urban Drainage Improvement W	Location :Georgetown			
		Elements	Cost (US\$)	Timescale (months)	Programme	Procurement
	3.1	Short Term Rehabilitation	750,000	8	Snort Lerm	Competitive tendering by local contractors
	3.2	Medium Term Rehabilitation	4,900,000	22	Medium Term	Competitive tendering by local/international contractors depending on scope of works
	3.3	Long Term Improvement Works	5,650,000	30	Long Term	Competitive tendering by local/international contractors depending on scope of works
		Total	11,300,000	60		

**Summary**: Short and Medium Term Works to rehabilitate the Georgetown drainage system to as far as possible its original capacity. Long Term works to undertake drainage improvements to reflect the increased loading on the system. Short and Medium Term Works concentrate on cleaning and de-silting main drains and road/alleyway drains, replacement of culverts and rehabilitation of outfall sluices and pump stations

Nr 4	Region 2 Drainage Improvement Works				Location : Region 2
	Elements	Cost (US\$)	Timescale (months)	Programme	Procurement
4	1.1 Short Term Rehabilitation	250,000	6	Short Term	Competitive tendering by local contractors
4	1.2 Medium Term Rehabilitation	1,250,000	18	Medium Term	Competitive tendering by local/international contractors depending on scope of works
4	1.3 Long Term Improvement Works	4,003,100	36	Long Term	Competitive tendering by local/international contractors depending on scope of works
	Total	5,503,100	24 + 36		

**Summary**: Improvement of the drainage system in Region 2 by planned and targeted interventions of priority works. Works will focus on public good drainage: rehabilitation of main drains, outfall sluices and pump stations. Implementation of new works where current system inappropriate e.g façade or collector drains, supplementary outfall sluices. Two phases: short term (clear and urgent needs) and medium term (after feasibility assessment) works

Nr	5	Region 3 Drainage Improvement Works				Location : Region 3
		Elements	Cost (US\$)	Timescale (months)	Programme	Procurement
	5.1	Short Term Rehabilitation	250,000	6	Short Lerm	Competitive tendering by local contractors
	5.2	Medium Term Rehabilitation	2,000,000	18	Medium Term	Competitive tendering by local/international contractors depending on scope of works
	5.3	Long Term Improvement Works	6,484,900	36	Long Term	Competitive tendering by local/international contractors depending on scope of works
		Tota	8,734,900	24 + 36		

**Summary**: Improvement of the drainage system in Region 3 by planned and targeted interventions of priority works. Works will focus on public good drainage: rehabilitation of main drains, outfall sluices and pump stations. Implementation of new works where current system inappropriate e.g façade or collector drains, supplementary outfall sluices. Two phases: short term (clear and urgent needs) and medium term (after feasibility assessment) works

Nr	6	Region 4 Drainage Improvement Works				Location : Region 4	
		Elements	Cost (US\$)	Timescale (months)	Programme	Procurement	
	6.1	Short Term Rehabilitation	250,000	6	Short Lerm	Competitive tendering by local contractors	
	6.2	Medium Term Rehabilitation	1,250,000	18	Medium Term	Competitive tendering by local/international contractors depending on scope of works	
	6.3	Long Term Improvement Works	8,082,400	36	Long Term	Competitive tendering by local/international contractors depending on scope of works	
		Total	9,582,400	24 + 36			

**Summary**: Improvement of the drainage system in Region 4 by planned and targeted interventions of priority works. Works will focus on public good drainage: rehabilitation of main drains, outfall sluices and pump stations. Implementation of new works where current system inappropriate e.g façade or collector drains, supplementary outfall sluices. Two phases: short term (clear and urgent needs) and medium term (after feasibility assessment) works

Nr	7	Region 5 Drainage Improvement Works				Location : Region 5
		Elements	Cost (US\$)	Timescale (months)	Programme	Procurement
	7.1	Short Term Rehabilitation	250,000	6	Snort Lerm	Competitive tendering by local contractors
	7.2	Medium Term Rehabilitation	1,250,000	18		Competitive tendering by local/international contractors depending on scope of works
	7.3	Long Term Improvement Works	5,539,900	36	Long Term	Competitive tendering by local/international contractors depending on scope of works
		Total	7,039,900	24 + 36		

**Summary**: Improvement of the drainage system in Region 5 by planned and targeted interventions of priority works. Works will focus on public good drainage: rehabilitation of main drains, outfall sluices and pump stations. Implementation of new works where current system inappropriate e.g façade or collector drains, supplementary outfall sluices. Two phases: short term (clear and urgent needs) and medium term (after feasibility assessment) works

Nr	8	Region 6 Drainage Improvement Works				Location : Region 6
		Elements	Cost (US\$)	Timescale (months)	Programme	Procurement
	8.1	Short Term Rehabilitation	250,000	6	Snort Lerm	Competitive tendering by local contractors
	8.2	Medium Term Rehabilitation	1,250,000	18	Medium Term	Competitive tendering by local/international contractors depending on scope of works
	8.3	Long Term Improvement Works	7,088,000	36	- 5	Competitive tendering by local/international contractors depending on scope of works
		Tota	8,588,000	24 + 36		

**Summary**: Improvement of the drainage system in Region 6 by planned and targeted interventions of priority works. Works will focus on public good drainage: rehabilitation of main drains, outfall sluices and pump stations. Implementation of new works where current system inappropriate e.g façade or collector drains, supplementary outfall sluices. Two phases: short term (clear and urgent needs) and medium term (after feasibility assessment) works

Nr	9	<b>Conservancy Maintenance Equipment Contr</b>	Location : Region 3 & 4			
		Elements	Cost (US\$)	Timescale (months)	Programme	Procurement
	9.1	Equipment for maintenance over 5 year contract	700,000	60	Medium Term	Competitive tendering by local/international contractors depending on scope of works
	9.2					
	9.3					
		Total	700,000	60		

**Summary**: Provision and operation of maintenance equipment (weed cutters and pontoon mounted excavators/draglines) for the East Demerara and Boerasirie Conservancy under a 5 year maintenance contract

#### Services

Nr	10	Infrastructure Rehabilitation Unit	Location :All			
		Elements	Cost (US\$)	Timescale (months)	Programme	Procurement
	10.1	Staff salaries local - Short Term	144,760	8	Short Term	Direct appointment
	10.2	Staff salaries International Short Term	190,740	8	Short Term	Direct appointment
	10.3	Direct Expenses Short Term	74,484	8	Short Term	Local shopping
	10.4	Staff salaries local - Medium Term	398,090	22	Medium Term	Direct appointment
	10.5	Staff salaries International Medium Term	524,535	22	Medium Term	Direct appointment
	10.6	Direct Expenses Medium Term	199,731	22	Medium Term	Local shopping
		Total	1,532,340	8 + 22		

Summary: establishment and operation of a unit to manage and procure the short and medium term programme. Includes staffing the IRU committee, project manager, management team, accountant, clerical staff, office and transport

Nr 11	Boerasirie Conservancy Dam and Flood Relie	ef Design & S	upervision		Location :Region 4
	Elements	Cost (US\$)	Timescale (months)	Programme	Procurement
11.1	Topographic Survey	8,500	2	Short Term	Competitive tendering by local surveyors or direct appointment of Land & Surveys Commission (LSC)
11.2	Hydrographic Survey	46,000	3	Short Term	Ground survey: tender by local surveyors; echo sounding: Sea Defence
11.3	Flood Modelling	25,000	2	Short Term	Direct appointment of Emergency Works Modelling Team
11.4	Design and Tender Documents	140,000	4	Short Term	Competitive tendering - international/local consultant partnerships
11.5	Supervision of Works	230,000	18	Medium Term	Competitive tendering - international/local consultant partnerships
•	Total	449,500	8 + 18		

**Summary**: Analysis and design of flood relief measures to improve flood control on the Boerasirie Conservancy to an acceptable standard. Includes: a) topographic survey of the conservancy dam crest level to identify low areas; b) hydrographic survey of the conservancy and its waterways as data for flood management assessment; c) flood modelling - comprising hydraulic modelling to identify deficiencies in the existing system and to aid design of improver works; d) design of improved flood control measures, comprising design of basic dam raising/strengthening measures, design of new flood relief sluice or overtopping embankments, design of internal waterways; e) preparation of tender documents for the above works f) supervision of the works

Nr 12	2 East Demerara Conservancy Dam and Flood Relief Design & Supervision				Location :Region 4
•	Elements	Cost (US\$)	Timescale (months)	Programme	Procurement
12.1	Topographic Survey	19,000	4	Short Term	Competitive tendering by local surveyors
12.2	Hydrographic Survey	46,000	3	Short Term	Ground survey: tender by local surveyors; echo sounding: Sea Defence
12.3	Site Investigation	125,000	3	Short Term	Competitive tendering by local SI contractors
12.4	Feasibility Study	120,000	4	Short Term	Competitive tendering - international/local consultant partnerships plus direct appointments - Dams Specialist & Modelling Team
12.5	Design and Tender Documents	250,000	4	Short/Medium Term	Competitive tendering - international/local consultant partnerships plus direct appointmen of Dams Specialist
12.6	Supervision of Works	610,000	24	Medium Term	Competitive tendering - international/local consultant partnerships
	Total	1,170,000	9 + 24		

**Summary**: Investigations design and supervision of dam improvements and flood relief measures to improve flood control on the East Demerara Conservancy to an acceptable standard. Services will include: a) topographic survey; b) site investigation; c) hydrographic survey; d) flood modelling; e) feasibility study of options; f) detailed design and supervision

lr 13					Location : Georgetown
•	Elements	Cost (US\$)	Timescale (months)	Programme	Procurement
13.1	Condition inspections and survey	30,000	2	Short Term	Competitive tendering - international/local consultant partnerships
13.2	Prepare short and medium term strategy	50,000	3	Short Term	Include within Package 13.1
13.3	Feasibility study of long term improvements	75,000	4	Short Term	Include within Package 13.1
13.4	Design and Tender Documents Short/Medium Term	75,000	4	Short Term	Include within Package 13.1
13.5	Supervision of Short/Medium Term Works	282,500	27		Competitive tendering - international/local consultant partnerships
13.6	Institutional strengthening	75,000	27	Medium Term	Include within Package 13.1
13.7	Design & Supervision of Long Term Improvements	452,000	30	Long Term	Competitive tendering - international/local consultant partnerships
	Total	1,039,500	30 + 30		

**Summary**: Phased programme of survey, design and supervision for rehabilitation of the Georgetown Drainage system. Includes: a) condition inspections and surveys b) review of needs and preparation of coherent strategy for short & medium term; c) feasibility study for long term improvements; d) preparation of designs and tender docs for short and medium term works; e) institutional strengthening/public awareness programme; f) supervision

Nr 14	Regions 2 to 6 Drainage Rehabilitation Desig	Regions 2, 3, 4 ,5, 6			
	Elements	Cost (US\$)	Timescale (months)	Programme	Procurement
14.1	Inspections	50,000	2		Competitive tendering - international/ocal consultant partnerships
14.2	Prepare short and medium term strategy	150,000	3	Short Term	Include within Package 14.1
14.3	Design and Tender Documents Short Term Works	50,000	3	Short Term	Include within Package 14.1
14.4	Design and Tender Documents Medium Term Works	200,000	6	Medium Term	Include within Package 14.1
14.5	Supervision of Short/Medium Term Works	412,500	30	Medium Term	Competitive tendering - international/ocal consultant partnerships
14.6	Design & Supervision of Long Term Improvements	2,495,864	30+	3	Competitive tendering - international/ocal consultant partnerships
	Total	3,358,364	30 + 30+		

**Summary**: Phased programme of survey, design and supervision for rehabilitation of the drainage systems in Regions 2, 3, 4, 5, and 6. Includes: a) inspections b) review of needs and preparation of coherent, consistent strategy for short & medium term; c) preparation of designs and tender documents for short and medium term works; e) supervision of works

#### Goods

Nr	15	<b>Equipment for Water Conservancy Monitorin</b>	Location :Regions 3 & 4			
				Timescale		
		Elements	Cost (US\$)	(months)	Programme	Procurement
	15.1	Automatic rainfall/water level monitoring equipment	73,000		Medium Term	International shopping
	15.2	Support and training to HYDROMET	10,000			
		Total	83,000			

**Summary**: Supply and installation of automatic water level monitoring equipment and other monitroring support equipment for HYDROMET to monitor the East Demerara and Boerasirie Conservancies as a management and Flood Warning tool for Emergency response

#### 6 Institutional Arrangements

Construction of the Immediate Works will not be complete before the dissolution of the Task Force on 15 July 2005. The Immediate Works are expected to be complete within 4-6 weeks by mid-August. Without some form of management in place after that time it will not be possible to procure, manage and complete those Immediate Works. It is therefore necessary to have some interim management in place until commencement of the Short Term programme. It is recommended that the post of the Special Advisor continues. To support him it is recommended that those local consultants who have performed well supervising the Emergency Works are employed to complete the supervision so as to ensure the proper completion and sign off of those works. The local consultant's supervisory role should be expanded to include the contract management role that the international engineers supporting the Special Advisor were undertaking. Further part-time inputs by members of the Task Force should be allowed for to provide continuity in the completion of these works. Funds remain unallocated for consultancy which could be utilised. Unallocated funds are understood to be in excess of US\$ 100,000. The estimated cost of supervision by local consultants is about G\$20 M (US\$ 100,000). Funds for extension of the Special Advisor role would be available within unspent funds for that contract.

The organisational approach adopted for the Emergency Works worked well. The lessons learnt on this "model" have been used to put forward an approach for managing and implementing the Medium Term Plan. The overall organisation proposed is shown in Figure 6.1.

The Task Force would be replaced by an Infrastructure Rehabilitation Unit (IRU) which would have a number of similarities to the organisation of the Task Force. Its duties would be to monitor, manage and procure the Works, Services and Goods required under the Short and Medium Term Programme. The IRU would be composed of a Committee or Board and a Management Team for day to day implementation. The Committee would be made up of a number of members who have the trust and respect of the government and other stakeholders. The Committee would include a representative from a government ministry, probably from NDIB and the Project Manager, who would perform a similar role to the Task Force Special Advisor and would act as the Donor's Representative. The Committee would convene as the IRU Tender Committee for tender evaluation. The Committee would be full time employed and paid accordingly. The IRU would act as "Engineer" under the contracts. It is envisaged that the IRU would have a time-bound remit and that it would be dissolved at the end of the Medium Term. However long term integration into NDIA as its project execution unit should be considered.

The Project Manager would be supported by a management team of international engineers and local engineers drawn from ministries and local consultants. The size of the team would vary with workload. The team would be supported by an accountant and clerical support. The IRU would need office and transport. The proposed organisation of the IRU is shown in Figure 6.2.

Figure 6.1: Organisation for the Medium Term

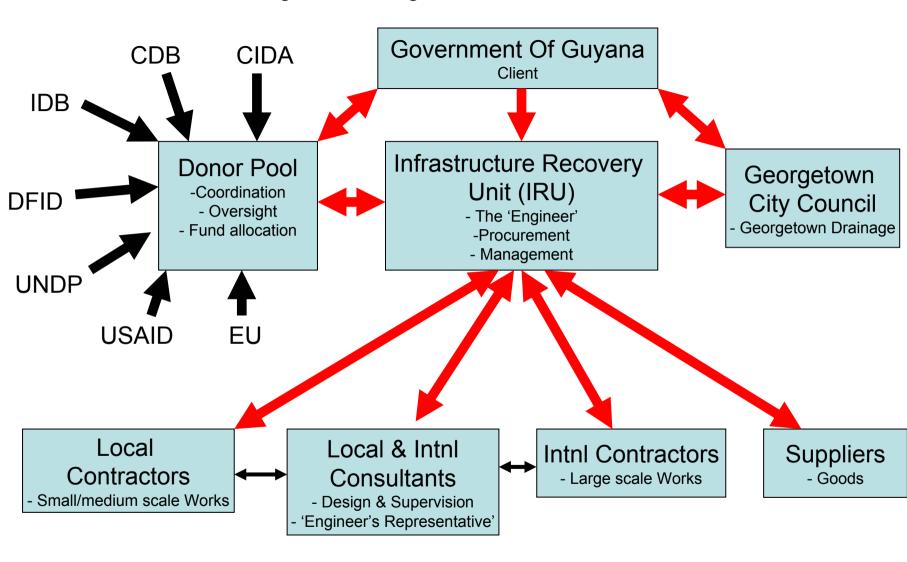
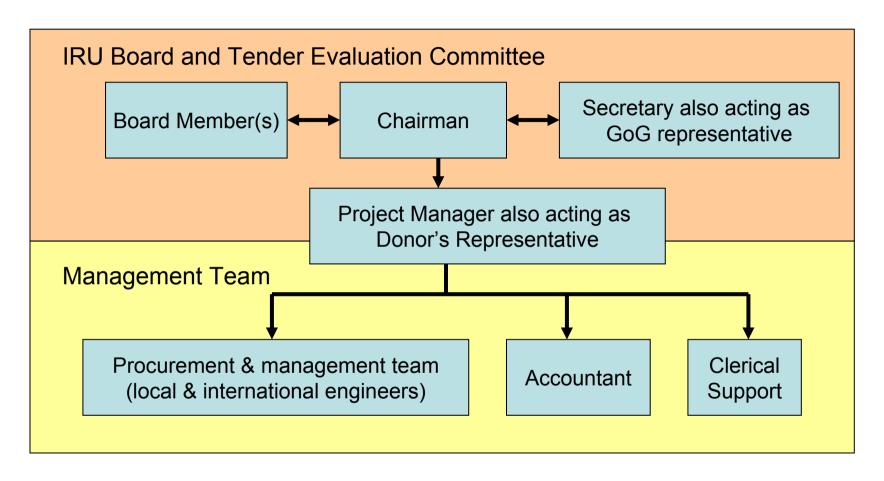


Figure 6.2 Infrastructure Rehabilitation Unit (IRU) Organisation



An example of the success of the Emergency Works has been the excellent co-operation achieved between donors and between donors, the Task Force and government to expedite allocation of funds, reduce bureaucracy and to continuously engage with the Task Force to monitor progress throughout the period. The special nature of the emergency situation encouraged such an approach and as the programme moves into the Medium Term some procedures will inevitably return to standard rules and approach. Nevertheless the management of the medium term programme aims to build on the good relationships developed and a Donor Pool is proposed for co-ordination, overview and fund allocation. However there is a real concern that the different procurement rules, different forms of contract, constraints and priorities of different donors will seriously slow the progress of approvals. It is recommended that the donors discuss whether it is possible to work together to adopt a common form of procedure that satisfies the financial control and oversight rules of each donor along with a common form of Works, Services and Goods Contracts such as the FIDIC suite of contract documents.

Some Packages are for drainage systems within Georgetown which fall within the responsibility of the City Council rather than NDIB. To ensure a consistent approach to implementation of the programme it is recommended that these packages are nevertheless procured and managed by the IRU but that a senior representative of the City Engineer's department is co-opted onto the IRU Committee for dealing with these packages. Similarly staff of the City Engineer's department would be part of the management team for day to day implementation of those packages.

Delays were encountered during the procurement of the Emergency Works owing to the government procurement structure and the limited staff resources available. To overcome these problems it is recommended that a special Contract Award Committee should be formed consisting of the Chairman of the Central Tender Board, and representatives from the Office of the President and the Auditor General's Office. The Tender Evaluation report of the IRU Tender Committee can then be emailed to all three members with hard copies being hand delivered. The Committee should then meet with the IRU Committee within one week to discuss, agree, with any necessary modifications, and issue the Contract Award letter.

Works and Goods within the Short Term programme will be procured by competitive tendering by local contractors and local shopping respectively. Works in the Medium Term will be procured by competitive tendering by local or international contractors depending on the size of contract. Works to the East Demerara Conservancy Dam would be procured through international competitive tendering. Local competitive tendering should follow a prequalification stage with pass/fail criteria followed by lowest price bidding for those passing the prequalification stage. This reduces the subjective nature of the tender evaluation and allows more rapid evaluation and agreement of the preferred bidder.

Consultants for design and supervision would generally by procured by international tendering using local/international consultancy partnerships, though some elements of work e.g. modelling and specialist dam expertise should be by direct appointment as they are a continuation of services carried out under the emergency response.

The long term objectives of the programme sit within a much wider framework of institutional issues which it is essential to consider as they impact on the long term sustainability of the programme. Action on these issues should thus be seen to be a pre-requisite for implementation of the programme.

Guysuco currently carry out a range of drainage activities within and in the vicinity of its estates both under and out-with their formal responsibilities including works of general public good. There is current uncertainty over the long term future and direction of the sugar industry particularly as a consequence of upcoming changes to the EU's sugar subsidy regime. The long term consequences of this on drainage are difficult to predict but could include changes in duties and responsibilities and a reduction in the formal and informal drainage and flood control assistance that Guysuco currently provide.

Strengthening of development planning and control is needed with a particular focus on the issue of drainage. The planning and implementation of the expansion of urban areas with housing schemes needs to ensure that the schemes are sited in areas with lower flood risk, that they include new drainage systems of an appropriate standard and that schemes do not increase the burden on existing drainage systems. Improvements to the main drainage system where schemes will increase drainage flows should be a condition of consent. Improved enforcement of development control is required to avoid encroachment into or filling in of drains, which is a common problem. Institutional strengthening and resources will be required to achieve this. GoG should investigate ways of achieving this.

It has been reported that maintenance of and improvements to the drainage system in Georgetown municipality is hampered by political issues as well as lack of funds. Funding and focus for drainage works has to compete with the demands from other infrastructure and services provided by the municipality. Solid waste is a major issue for Georgetown which also has a direct impact on the drainage system. These conflicting agendas and priorities are likely to cause difficulties in gaining approval and funds for significant drainage works in Georgetown and to make the system sustainable in the long term. The long term solutions to such issues are complex and it would be trite to suggest simple answers here. CIDA are currently providing assistance to Guyana's six municipalities through the Municipal Governance and Management Program. Synergies with this program should be sought to identify solutions that would allow better management of the Georgetown drainage system. Whether this should be through institutional strengthening, establishment of a drainage department, transfer of responsibilities or other means should be investigated.

The D&I Act passed last year formalises some of the informal D&I arrangements and sets the policy for what is hopefully a revitalisation of the NDIB into the NDIA to undertake expanded drainage duties. Public good drainage responsibility passes to NDIA from the RDCs. Hopefully this will allow a greater focus on drainage compared with the former situation where drainage had to compete with other RDC services. The central organisation should also provide better strategic planning of improvements with greater access to funds. A key success factor for the NDIA in its maintenance activities will be ensuring that corruption is avoided and that there is adequate management and supervision of works to assure the quality of works and that payments to contractors reflect work actually done. A key issue will be its accountability as the link that existed between service provider (RDC) and electorate will be removed. Private (secondary system) drainage falls under the responsibility of Water User Associations and where they don't exist NDCs. How this will work in practice is only just being tested.

#### 7 Programme

The rehabilitation programme has been divided into three phases to give an overall programme duration of 5 years:

- a) **Short Term**: next 8 months leading up to and into the next rainy season (July 2005 to February 2006)
- b) **Medium Term**: the subsequent 22 months leading up to the December 2007 rainy season (March 2006 to December 2007)
- c) **Long Term**: a period of 2 ½ years following on from the Medium Term (January 2008 to June 2010)

This report concentrates on the Short and Medium Term. A programme detailing the timescale for each element of the rehabilitation packages has been prepared and is shown in Figure 7.1.

The Short Term will focus on three aspects, firstly the establishment and operation of the Infrastructure Rehabilitation Unit (IRU) to manage and procure Works, Services and Goods; secondly the procurement, implementation and supervision of urgent construction works that have already been identified during the Emergency Works as a high priority and thirdly the undertaking of investigations, planning and designs for Medium Term Works that are required before implementation can take place.

The Medium Term will focus on the procurement, implementation and supervision of construction Works. There will of course be some overlap in activities between the Short and Medium Term and between the Medium and Long Term.

A challenging but achievable programme has been set out in Figure 7.1. To meet such a programme will require high level strategic planning and agreement at each phase. In progressing the Short and Medium Term programme there will be some key strategic decisions to be made about the future of the drainage systems in Guyana that will require government consensus and approval. These decisions and the probable milestones by when decisions need to be made are indicated in Table 7.1.

A timetable of strategic planning activities and milestones required to be carried out by GoG to achieve the programme is set out in Figure 7.2.

**Table 7.1 Decision Milestones** 

Decision	Process for Decision making	Date of Milestone
Decision on the long term future of the East Demerara Conservancy: whether to pursue for the long term the MMA Stage III (and also Stage II) projects and hence how much of the EDWC dam needs to be re-constructed, or whether to re-construct the EDWC dam. In either case a decision on the alignment of the re-constructed EDWC dam is required.	<ol> <li>Recommendations of feasibility study into options for EDWC (Package Nr 12) to inform decision making.</li> <li>Round-table review of recommendations by NDIB and Conservancy Board plus representatives of Guysuco, Rice Growers Association and other stakeholders to develop consensus on way forward</li> <li>Present proposals to senior minister for support</li> <li>Present to cabinet for government approval</li> </ol>	31 January 2006
Decision on whether to pursue long term improvements to Georgetown Drainage system	<ol> <li>Recommendations of feasibility study into options for Georgetown (Package Nr 13) to inform decision making.</li> <li>Round-table review of recommendations by City Engineers Department plus representatives of NDIB, and other stakeholders to develop consensus on way forward</li> <li>Present proposals to City Council for support/approval</li> <li>Present proposals to cabinet for government approval</li> </ol>	31 March 2006
Decision on the priorities for drainage improvement of the coastal areas in Regions 2, 3, 4, 5 and 6: which areas have highest priority, whether agricultural or settlement drainage has highest priority, what standard of drainage should be the target	<ol> <li>Recommendations of strategy developed for drainage in the Regions (Package Nr 14) to inform decision making.</li> <li>Round-table review of recommendations by NDIB, RDCs plus representatives of NDCs, Guysuco, Rice Growers Association and other stakeholders to develop consensus on way forward</li> <li>Present proposals to senior minister for support</li> <li>Present proposals to cabinet for government approval</li> </ol>	31 December 2005
Decision on whether and how to fund adequate maintenance of the improved systems to avoid wasting the investment	Recommendations of Packages 12 to 14 to inform decision making.     NDIB to develop recommendations     Present proposals to senior minister for support     Present proposals to cabinet for government approval	31 December 2005

Figure 7.1	Short 7	Term							Mediun	n Term													Long T	erm		
Short and Medium Term Programme	2005	161111					2006		2006										2007				2008	Cilli	2009	2010
Onort and mediani Term Trogramme	July		C4	er October	Name	-D	January	February	March	April	May	June	July		0	. 0-4-1	November	D	Q1	Q2	Q3	Q4	Q1& Q2	02 8 04	2003	2010
	July	August	Septembe	October	Novembe	December	January	rebruary	March	April	iviay	June	July	August	Septembe	October	November	December	QI	Q2	Q3	Q4	Q1& Q2	Q3 & Q4		
Works		ļ		<u> </u>	<b>-</b>		ļ	1						ļ												
Works		<del> </del>	<b></b>	<del>                                     </del>	<b></b>	<b></b>	<b></b>	<del> </del>						<del> </del>	<u> </u>	<u> </u>					<b></b>					
0. Immediate Works	<b></b>	<b>†</b>		<b></b>	<del> </del>	<u> </u>	<b></b>	<del> </del>	<b></b>				-	1	<b></b>	<u> </u>										
Completion of Immediate Works					<b></b>									1	<b></b>						<del>                                     </del>					
Completion of immediate Works					<b></b>										<b></b>											
Boerasirie Water Conservancy Flood Relief Works		<b> </b>							<b></b>					<b></b>	<b></b>											
Raising low dam crest																										
Completion of Patosi channel excavation	1																									
Clearing internal waterways Naamryck to Waramia																										
Repair of Naamryck Tail Sluice	<b></b>	<b>†</b>						<b></b>					i	<b>†</b>												
Excavation internal waterways Naamryck to Waramia																										
Flood relief improvements																										
2. East Demerara Water Conservancy Improvement W	orks																									
New Dam: Non Pareil to Flagstaff																										
Dam rehabilitation: Nancy to Non Pareil, Flagstaff to Madu	uni																									
Construction of MMA Stage III																										
Reconstruct head regulators																										
New relief structure																										
3. Georgetown Urban Drainage Improvement Works																										
Short Term Rehabilitation																										
Medium Term Rehabilitation																										
Long Term Improvement Works																										
4. Region 2 Drainage Improvement Works																										
Short Term Rehabilitation																										
Medium Term Rehabilitation																										
Long Term Improvement Works																										
5. Region 3 Drainage Improvement Works																										
Short Term Rehabilitation																										
Medium Term Rehabilitation					J																					
Long Term Improvement Works																										
					L								l							L		L				
6. Region 4 Drainage Improvement Works																										
Short Term Rehabilitation	L																									
Medium Term Rehabilitation	L	ļ		ļ																					J	
Long Term Improvement Works	<u> </u>																oxdot									
	L	ļ		ļ	ļ			ļ							ļ							L				
7. Region 5 Drainage Improvement Works	Ļ																$\sqcup$									
Short Term Rehabilitation	<u> </u>																									
Medium Term Rehabilitation	<u> </u>	ļ		<u> </u>	L																					
Long Term Improvement Works	<u> </u>																									
	<b></b>	ļ		<u> </u>	ļ	ļ			ļ					ļ	ļ	<u> </u>					L					
8. Region 6 Drainage Improvement Works	Ь—																									
Short Term Rehabilitation	<b></b>																									
Medium Term Rehabilitation	<b></b>	ļ		<b></b>		ļ																				
Long Term Improvement Works	Ь—																$\sqcup$									
	<b></b>	ļ		<del> </del>	ļ				ļ					ļ	ļ											
9. Conservancy Maintenance Equipment Contract	<u> </u>																									
Equipment for maintenance over 5 year contract	<u> </u>																									
	<u> </u>	ļ		ļ	L									ļ	L		$oxed{oxed}$									
	L	<u> </u>		<u> </u>	<b> </b>				L		L	<u> </u>	l	l	l		L				l	L				

Figure 7.1	Short 7	Term							Mediur	m Term													Long 1	Term		
Short and Medium Term Programme	2005	161111					2006		2006										2007				2008	Cilli	2009	2010
Short and Medium Term Programme																									2009	2010
	July	August	Septembe	r October	Novembe	r December	January	February	March	April	May	June	July	August	September	r October	November	December	Q1	Q2	Q3	Q4	Q1& Q2	Q3 & Q4		
Services						-			ļ																	<b>_</b>
Immediate Works Management & Supervision																						ļ				ļ
Management of Immediate Works																										ļ
Supervision of Immediate Works				L		<u> </u>	L	<u> </u>			L		L		<u> </u>		L	LI		<u> </u>	<u></u>	L		<u> </u>	L	<u> </u>
																										<u> </u>
10. Infrastructure Rehabilitation Unit																										
Establishment																										
Short Term Management & Procurement																										
Medium Term Management & Procurement																										
11. Boerasirie Water Conservancy Dam and Flood Reli	ef Desig	ın & Sup	ervision																							1
Topographic Survey																										
Hydrographic Survey									l													T	1	i		
Flood Modelling									· · · · · ·														<b>1</b>			
Design and Tender Documents		<b> </b>												<b></b>	<b></b>						l		<b>†</b>	<b> </b>		
Supervision of Works		<b>!</b>	l	<b> </b>																	<b></b>	<del>                                     </del>	<b>†</b>	l	<b></b>	<b></b>
Supervision of Works																										$\vdash$
12. East Demerara Water Conservancy Dam and Flood	Relief F	Dosian &	Supervi	sion										-									<del> </del>	-		-
_	Keller	Jesigii a	Supervi	31011																		<del>                                     </del>	1			<del>                                     </del>
Topographic Survey		-																								
Hydrographic Survey															<del> </del>						<del> </del>					
Site Investigation																										
Feasibility Study		<del> </del>													ļ					ļ	<u> </u>	├				
Design and Tender Documents					-																					├──
Supervision of Works																										—
13. Georgetown Urban Drainage Design & Supervision																										—
Condition inspections and survey		ļ																								ļ
Prepare short and medium term strategy		ļ									ļ				ļ			ļ		ļ	ļ	ļ		ļ		ļ
Feasibility study of long term improvements																										<u> </u>
Design and Tender Documents Short/Medium Term																										
Supervision of Short/Medium Term Works																										
Institutional strengthening																										
Design & Supervision of Long Term Improvements																										
14. Regions 2 to 6 Drainage Rehabilitation Design & St	upervisi	on																								$oxed{oxed}$
Drainage Design Masterplanning																	L	L		L			L	L		
Prepare short and medium term strategy																										
Design and Tender Documents Short Term Works																										
Design and Tender Documents Medium Term Works																							1			
Supervision of Short Term Works																										
Supervision of Medium Term Works																							1	T		
Design & Supervision of Long Term Improvements																										
and the second s																										
																							1			
Goods		<b></b>	l			· · · · · ·			<b></b>	<b></b>				<b></b>	<b></b>					<b></b>	<b></b>	$\vdash$	<b>†</b>	<b></b>		
		<b></b>				<b></b>			l					l									<b>†</b>	<b> </b>		
15. Equipment for Water Conservancy Monitoring and	Manage	ment			<b></b>				·					-						<b> </b>		<u> </u>	<b>†</b>	<b> </b>		
Automatic water level monitoring equipment	unuge																						1			$\vdash$
Automatic water level monitoring equipment			<del> </del>				<del></del>								<del> </del>			<del></del>					+			

Figure 7.2	Short '	Term							Mediur	n Term											
Short and Medium Term High Level Planning	2005						2006		2006										2007		
	July	August	Septembe	er October	Novembe	r December	January	February	March	April	May	June	July	August	Septembe	er October	Novembe	December	Q1	Q2	Q3
				ļ																<b> </b>	ļ
Develop GoG consenus on action for Medium Term																					
GoG Agreement to progress the Medium Term Programme	\$	w <del>ě</del>		<u> </u>																	
Management of Immediate Works and progression of plans for Medium Term by NDIB						<u> </u>															
GoG requests to donors for assistance																					
Initial discussions and negotiations with donors for basis to proceed																				L	l
Secure sufficient funding to establish IRU and start Short Term programme		3/4×																			
Establish IRU					1											ļ.					
IRU Operational			3	ή <sup>‡</sup>																	
Secure sufficient funding for remainder of Short Term programme				₹	yest gyest															1	
Ongoing discussions and negotiations with donors for medium term packages																					
Secure funding for sufficient proportion of medium term works to proceed						₹	î.														
Review long term strategy and proposed works for the EDWC/MMA Stage III																					
Agreement on strategy for the EDWC/MMA Stage III							3,	h <sub>t</sub>												1	
Secure funding for agreed EDWC/MMA Stage III option								3,	W.F												
Secure sufficient funding for remainder of Medium Term programme														3	put put					1	
																				1	
		I		T												T					
																1					

# 8 Funding

The government has a unique window of opportunity to access aid funding for flood control and drainage rehabilitation. Donor interest has been mobilised by the emergency situation and donors are waiting for coherent proposals from government. It is recommended that the GoG act rapidly by requesting assistance on the basis of this Medium Term Plan to seize that opportunity.

One of the loans that has many synergies with the Medium Term programme is the IDB funded Agricultural Sector Support Programme (ASSP). This loan for US\$ 24M was approved in 2004 and the Ministry of Agriculture was beginning to implement it when the January 2005 floods diverted staff resources and focus away from it. It includes components on institutional strengthening, crop diversification, rice improvement and drainage and irrigation infrastructure improvement. The latter component comprises of some \$ 16 M of Works in nine selected areas covering Regions 3, 4 and 6. It should be noted that some of the Works proposed under the ASSP have already been carried out under the Emergency Works. The table below summarises these works which total about G\$ 120 M (US\$ 600,000).

Table 8.1: Works within the ASSP carried out under the Emergency Works

Description	Area		Approximate Value (G\$ M)
Region 3			, ,
Parika Outfall	Vergenoegen/Bonasika		6.8
Vergenoegen revetment	Vergenoegen/Bonasika		2.7
Barnwell Box	Vergenoegen/Bonasika		1.9
Steel Door at Naamryck	Vergenoegen/Bonasika		1.0
Desilting Canal No 2	Canals Polder		4.9
A Line Drain	Canals Polder		2.4
Centreline head regulator gate	Canals Polder		0.2
B Line Tail Wall	Canals Polder		0.6
Region 4			
Golden Grove East Drain	Golden Grove/Victoria		1.3
Victoria Sluice	Golden Grove/Victoria		8.6
Golden Grove Sluice	Golden Grove/Victoria		9.0
Golden Grove Middlewalk	Golden Grove/Victoria		2.5
Nabaclis Middlewalk	Golden Grove/Victoria		1.7
Jetting Outfalls	Golden Grove/Victoria		2.0
Craig Milne Drainage Canal	Golden Grove/Victoria		8.9
Cane Grove Pump Stations <sup>1</sup>	Cane Grove		64.0
Region 6			
Grading Dams	Black Bush		2.0
		Total	120.5

includes estimated cost of pumpset which was donated

A formulated plan is required from government to request donors for allocation of funds. Until that is done it is somewhat premature to speculate on what funds could be made available and the timescale for agreement. It is understood from initial discussions that the following potential funding streams should be investigated:

**Table 8.2 Potential Funding Streams** 

Donor	Funding	Comments
IDB	US\$ 2.4 M  plus possible reallocation from the \$16 M Works under the ASSP including \$600,000 of ASSP work already carried out	For Emergency Assistance within 9 months of the emergency.  Discussion required with IDB on whether synergies with the ASSP loan could result in re-prioritisation of D&I works to the Medium Term Works
EU	Euro 20 M	Potential, lead in time perhaps 1 -2 years?
UNDP	US\$ 100,000 or more	For Consultancy Services only. Unallocated from existing funding of Task Force – could be utilised to complete Immediate Works management and supervision
CIDA	Not known	
DfID	Not certain	Unlikely to be able to provide more funds
USAID	Not known	
CDB	US\$ 3 M	Potential, proposed for Works in Regions 2 and 5 as Emergency Works in these areas was limited
Others	Not known	
Total	Not known	

It is understood that the G\$ 480 M (US\$ 2.4 M) for emergency works offered by IDB needs to have contracts awarded within 9 months of the emergency. This indicates that by the end of October 2005 contracts should be awarded. The GoG is not currently taking forward this offer from IDB. Action on this is required urgently. The Short Term Works suitable for award within this timescale include:

Table 8.3: Options for Scope of Works for funding under IDB Emergency Response

Option A	Cost (G\$ M)	Comments							
Package 1 Boerasirie Water Conservancy Flood Relief Works									
1.1 Raising low dam crest	10	Tender documents straightforward to prepare as continuation of works carried out under the Emergency Works							
1.2 Clearing Internal waterways Naamryck to Waramia	60	Tender documents straightforward to prepare							
1.4 Excavation of internal waterways Naamryck to Waramia – 80 %	410	Tender documents straightforward to prepare, 80 % of estimated scope of Works could be completed							
Total	480								

Option B	Cost (G\$ M)	Comments
Package 1 Boerasirie Water Con	servancy Flood R	elief Works
1.1 Raising low dam crest	10	Tender documents straightforward to prepare as continuation of works carried out under the Emergency Works
1.2 Clearing Internal waterways Naamryck to Waramia	60	Tender documents straightforward to prepare
1.4 Excavation of internal waterways Naamryck to Waramia – 40 %	205	Tender documents straightforward to prepare, 40 % of estimated scope of Works could be completed
Package 3 Georgetown Urban Drai	nage Improvemen	t Works
3.1 Short Term rehabilitation of Georgetown Drainage System (50 %)	205	Little work carried out so far under the emergency situation. About 50 % of proposed Short Term Works could be carried out
Total	480	

### 9 Risks and Constraints

The success of the medium term programme will rely on the continued cooperation of stakeholders: donors, OoP, NDIB, MoA, RDCs, NDCs, Central Tender Board, City Council, consultants, contractors and others. The political will to drive this programme forward will be needed to ensure that action does not become bogged down in bureaucracy and conflicting priorities and agendas.

The extent of funding that government and donors are willing to make available will dictate the extent to which the programme can be fully implemented. A realistic programme has been developed which as far as possible reflects the urgent needs of flood control and drainage and is not simply "a wish list". The constraints and conditions that may be imposed prior to approval of implementation are unclear and may affect the timing of the programme.

The biggest long term risk is the sustainability of the improved systems and the main risk to their sustainability is lack of funding for maintenance. It cannot be over-emphasised that without commitment from government on this then there is a serious risk that the investment will be wasted. With the passing of the recent D&I Act the legal framework exists for the management, operation and maintenance of the public good drainage system on a nationwide scale under the NDIA and the management, operation and maintenance of private good drainage systems through Water User Associations and probably NDCs. The words of 40 year's ago still unfortunately ring true today:

"The fundamental need for the adequate maintenance and supervision of completed projects, the levying and collection of rates and proper land tenure, is diminished neither by the longevity of these problems nor by their platitudinarian nature" [5]

Memories can be short and there is a risk that the memory of the events of January 2005 will be overtaken by more recent issues and concerns. It is therefore essential to avoid the risk that the momentum gained so far peters out. This will require rapid action to ensure continuity between the Emergency Works that are coming to an end and the establishment of the IRU and the subsequent start of the Short Term programme.

# 10 Recommendations

The detailed recommendations for the Short and Medium Term are contained in Appendix A – Implementation Packages. It is recommended that the following is carried out as a matter of urgency:

- Internal GoG discussions to gain consensus that the Medium Term Plan should be implemented
- In order that the Immediate Works can be completed the role of managing the contracts should be passed to NDIB when the Task Force is dissolved. It should be supported by those local consultants who have performed well supervising the Emergency Works. The local consultants will supervise the works and contract manage the works assisted by further part-time inputs by Task Force members to ensure continuity. The role of Special Advisor should be extended for one month using unspent funds within the contract for the Special Advisor. The UNDP should be requested to allocate funds that remain in the existing consultancy budgets to achieve this.
- GoG should make requests for assistance and hold discussions leading to agreement in principle with donors and government to secure funding for the Short Term programme. In particular GoG should urgently hold discussions with IDB on a) the US\$ 2.4 M that has been offered for emergency assistance but needs to be allocated to approved emergency works within 9 months of the emergency (the proposed work packages for utilisation of those funds are given in this report in Chapter 8) and b) refunding of US\$ 600,000 of ASSP works that have been carried out under the Emergency Works.
- Establish the Infrastructure Rehabilitation Unit to manage the programme and if necessary assist with completing the procurement/management of the Immediate Works.

The impact of floods would be considerably lessened if there is greater attention to maintenance of the drainage infrastructure. To achieve this it is recommended that GoG pursue capacity building in those government ministries responsible for drainage, improved maintenance funding and solutions to institutional arrangements where they are currently hampering effective management of the drainage systems.

The near-completion of the Emergency Works programme should not be seen as "the beginning of the end" of the country's response to the January 2005 floods but just "the end of the beginning".

# References

- 1. Report on Conservancy Flood Management Modelling, Dr R Wardlaw, Task Force for Infrastructure Rehabilitation, May 2005
- 2. Report of Visit by Dams Specialist, C Wagner, Task Force for Infrastructure Rehabilitation, April 2005
- 3. Hydrology and Water Resources, Guyana Drainage and Irrigation Systems Rehabilitation Project, Mott MacDonald, Ministry of Agriculture, June 2004
- Vergenoegen/Bonasika and Den Amstel Fellowship Bidding Documents Volumes 1 and 2, Guyana Drainage and Irrigation Systems Rehabilitation Project, Mott MacDonald, Ministry of Agriculture, July 2004
- 5. The Mahaica-Mahaicony-Abary Water Control Project, Report on Stage 1, R F Camacho, Drainage and Irrigation Department, British Guiana, May 1961
- 6. Final Report on a Study of Drainage Outfalls, Ministry of Public Works in association with Halcrow, January 1973
- 7. Mahaica-Mahaicony-Abary (MMA) Project Stages II and III, Project Profile Report, R F Camacho and A Dharry, Inter-American Development Bank, (undated though drawings dated November 1997)
- 8. Guyana 2005 Flooding: Agricultural Recovery Assessment, Special Mission March 7-17 2005 Aide Memoire, Inter-American Development Bank
- 9. Georgetown Water and Sewerage Masterplan part IV Primary Drainage System, Volume 1 Existing Services, Halcrow, Guyana Water Authority, March 1995.
- 10. Guyana Poverty Reduction Strategy, Progress Report, 2005
- 11. Master Plan for Rehabilitation of D&I Systems, NEDECO, March 2000
- 12. Sedimentation Investigation of Rivers and Harbours, Georgetown, Guyana, US Corps of Engineers, 6-10 June 2005
- Post Flood Assessment of Municipal Services, Infrastructure and Matters relating to Municipal Interests, H Muntz et al, Municipal Governance and Management Program, March 2005
- 14. Guyana Floods Geotechnical and Hydraulic assessment of the East Demerara Conservancy Dam, UNDAC, February 2005
- 15. Macro socio-economic assessment of the Damages and Losses caused by the January-February 2005 Flooding, ECLAC, 2005
- 16. Floods, health and climate change: a strategic review, R Few et al, Tyndall Centre for Climate Change Research, 2004

17. Floods and Reservoir Safety, Institution of Civil Engineers, 1996

# Appendix A Programme Packages

### Package Nr 01: Boerasirie Conservancy Improved Flood Control Measures

# **Background**

The Boerasirie Conservancy in Region 3 was constructed in the 1950s to provide flood protection and water supply to the coastal area of Region 3. It has a total catchment of 436 km², the conservancy itself covers a vast area of about 254 km² at the elevation of its main spillway crest. The conservancy dam runs for some 41 miles. It provides flood protection to an area of the order of 380 km² (100,000 acres) and a population of up to 100,000.

In the January 2005 floods the conservancy dam was not breached. However overtopping to a shallow depth did occur primarily along low areas of the north east dam between Leonora and Naamryck and it is a matter of extreme good fortune that such overtopping did not result in a major breach. These areas are known to be low and have experienced overtopping during floods in recent years. As in 2005, this overtopping fortunately did not cause breaching. Temporary repairs using timber had been carried out following those floods. Part of the low area have subsequently been built up using clay bags under the Emergency Works however sections of the dam remain low. At its lowest point the dam crest is reported to be only 60 mm above the level of the 8,000 foot weir crest and at its highest point only 214 mm above the weir crest. Such a small freeboard means that there is no real margin of safety.

The January 2005 flood highlighted the need for rehabilitation of the conservancy dam to an acceptable minimum standard.

Other than its low crest level the Boerasirie Conservancy dam is generally acknowledged to be in a reasonable structural condition. This is confirmed by inspections carried out by Mr Chris Wagner, Dams Specialist to the TFIR [2] and also by Mr Andrew Kirby in 2003/2004 under the Agricultural Sector Programme (ASP).

Dr Robin Wardlaw carried out hydrological and water resource analysis of the conservancy under the ASP [3] and subsequently undertook preliminary modelling of the conservancy for the TFIR, the latter being described in the Report on Conservancy Flood Management Modelling [1]. Analysis of water level records from the January 2005 flood showed that water levels in much of the conservancy (from Naamryck round to Potosi) were considerably higher than water levels at the western end of the conservancy (Waramia) where the major flood relief structures are located. This suggests that internal conservancy waterways between the two are constricting flow and that the conservancy is not getting the full benefit of the western relief structures (Waramia Relief Sluice and the 8,000 ft weir). The modelling showed that the conservancy does not act as a level pool of water. The Report also highlighted the fact that the 8,000 ft weir is not acting at its design capacity due to vegetation growth. This, along with the restricted waterways led to the situation identified in the report that "were the weir functioning properly the Boerasirie Conservancy would have been able to accommodate the January 2005 flood without overtopping".

# Aims and Objectives of the Intervention

The aim of the intervention is to raise the standard of the conservancy's dam and flood relief structures up to an acceptable minimum standard

The objective of the intervention is to implement a number of flood control works to meet the above aim. These works will include:

- raising of low areas of crest along the dam
- widening internal waterways between Naamryck and Waramia

The findings of the conservancy modelling and design will determine which of the following may also be required:

- improving the hydraulic conditions at the 8,000 ft weir
- construction of over-toppable embankment sections
- construction of an additional relief structure
- modification of other existing structures and channels for relief e.g. the use of Salem, Hubu or Maripa Main Drains or the abandoned sluice at Potosi.

### **Benefits of the Intervention**

This intervention will result in improved flood control on the Boerasirie Conservancy. The benefits of improved flood control on the Boerasirie Conservancy arise from the reduction in the risk of dam breaching and overtopping leading to the following benefits:

- reduced the risk of loss of life to people in Region 3
- reduced risk of flood damage to agricultural land
- reduced risk of flood damage to infrastructure in Region 3 (roads, D&I systems, power, telephone, sewage, hospitals, schools
- reduced risk of flood damage to residential property and contents
- reduced risk of damage to businesses
- reduced risk of health problems arising from flooding
- confidence to live, work and enjoy life
- confidence to invest in the Region

Quantification of the direct and indirect economic benefits of the intervention is beyond the scope of this plan however these benefits will affect a significant number of people over most of the coastal strip of Region 3.

The reduction in risk that can be achieved by relatively straightforward measures is considerable. Currently overtopping occurs for relatively modest floods (a 100 year flood will result in overtopping by as much as 60 mm [3]) and a number of overtopping events have occurred in the last ten years. For the relatively modest investment proposed below the risks can be reduced so that overtopping will not occur in a 1,000 year flood or potentially even a 10,000 year flood. The latter being a typical level of acceptable risk, internationally, in situations where considerable damage and the risk of loss of life exists.

### **Potential Works**

### Raising of low areas of crest

Raising of low areas of the crest is fundamental to improving the standard of the conservancy dam. The dam is only as strong as its weakest link. Identifying the weaknesses and bringing them up the general standard of the rest of the dam is a straightforward measure for improving flood control with clear benefits.

A survey of the crest of the dam is not available, except between Leonora and Naamryck and has been recommended under Package Nr 11. Only an initial assessment of the extent of dam raising can therefore be made at this stage. Raising of some of the lowest areas of the dam with clay bagwork formed part of the Emergency Works. Some G\$ 9 M of works was undertaken to raise the dam over about a 5,800 m section between Leonora and Naamryck. It is estimated that an allowance should be made for raising the dam over a further 4,000 m to complete the section between Leonora and Naamryck. The rest of the dam is generally at a higher level, though this needs to be confirmed by the topographic survey. A nominal allowance of a further 1,000 m of raising has been assumed for local low spots outside the Leonora to Naamryck section.

The works undertaken as Emergency Works raised the dam to a crest level of 19.2 mGD (63.0 ftGD) which is approximately the peak flood level in the conservancy during the January 2005 floods. Initial modelling [1] suggests that if the internal waterways are opened up and the 8,000 ft weir is operating at its design capacity (or alternative relief measures are constructed to give an equivalent discharge) then water levels during the January 2005 flood would have been around 18.8 m GD (61.7 ftGD). Thus undertaking the dam raising and carrying out the relief structure improvements would result in a dam with a freeboard of about 0.4 m (1.3 ft) during an extreme flood (January 2005 equivalent, approximately 10,000 year flood). With wave action in the conservancy known to be limited this size of freeboard is probably at the minimum adequate to give confidence of the dam's safety. A crest level of 19.2 mGD (63.0 ftGD) has therefore been assumed when estimating the cost of raising works. A crest width of 3.65 m (12 feet) has been assumed.

The cost of raising works is estimated at G\$ 10 M (US\$ 50,000).

### **Completion of Potosi Relief Channel**

The Potosi Relief Channel was excavated as part of the Emergency Works to increase the capacity of flood relief for the conservancy. However the most downstream section could not be completed within the timescale due to high water levels which prevented access to carry out the works. A length of about 2000-3000 linear feet (600-900 m) remains to be completed. It is recommended that this is carried out within the Short Term to fully achieve the benefits from the Emergency Works already carried out. The cost is estimated at G\$ 20 M (US\$ 100,000).

### Widening internal waterways

Preliminary modelling and water level records from the January 2005 floods have shown that there is a constriction in flow between Naamryck and the main relief structures: Waramia Sluice and the 8,000 foot weir. The modelling indicated that removing this constriction and improving hydraulic conditions at the weir would have reduced water levels in the conservancy by about 0.4 m (from about 19.2 mGD to about 18.8 mGD) during the January 2005 floods [1]. This is clearly a considerable benefit for flood control at a low cost when compared with say raising the whole conservancy dam by 0.4 m.

The further modelling recommended in Package Nr 11 will identify the required waterway width to prevent constriction of flow to the relief structures. Works to widen the waterways can be considered as two elements: clearing of vegetation to reduce the hydraulic roughness of the existing channels and excavation to widen the channels to provide additional conveyance.

Tender documents were prepared during the Emergency Works for both clearing and excavation of the two sections of waterways within the conservancy that are likely to be restricting flow: one between Naamryck and Waramia and the other between Spillway and Potosi. The length of these sections of waterway are 20,100 m and 4,900 m respectively. Tender documents were prepared on the basis that channels should be excavated to a 75 ft (22.9 m) bed width, 1:2 side slopes and 10 ft (3.0 m) deep. Engineer's estimates for these works were prepared:

Works	Cost (MG\$)
Naamryck to Waramia	
Clearing	46.2
Clearing and Excavation	460.2
Spillway and Potosi	
Clearing	13.0
Clearing and Excavation	118.2

Clearing alone would only give a low cost short term improvement in hydraulic conditions. It was considered as an option during the Emergency Works as funds were limited. Clearing and excavation of the channel to the required design width is an appropriate medium term solution. The total costs are G\$ 59.2 M (US\$ 296,000) for clearing and G\$ 578.4 M (US\$ 2.89 M) for full excavation.

### Repair of Naamryck Relief Tail Sluice

At the Essequibo end of the Naamryck Relief Channel is a tail sluice comprising three radial gates. It appears to perform a number of potential functions – to prevent water (and possibly saline) ingress from the Essequibo, to maintain water levels in the channels upstream for irrigation and to prevent the Naamryck Relief Sluice accidentally draining the conservancy in the event of a gate failure.

It's current condition is very poor and some gates cannot be raised. This means that it blocks the relief channel and thus the relief sluice cannot be opened to its full capacity without risking causing flooding in the Naamryck and Lookout areas.

Designs and cost estimates for replacement of the gates were prepared under the ASP for implementation in the ASSP[4]. The cost of gate replacement is estimated to be G\$ 6 M (US\$ 30,000).

### Improving hydraulic conditions at the 8,000 foot weir

The 8,000 foot weir is the major flood relief structure on the Conservancy in terms of discharge capacity at high water levels. However it cannot currently discharge to its full capacity due to poor hydraulic conditions. In front of the weir is a bank of vegetation at least 15 m wide which restricts flow as well as vegetation downstream of the weir which could restrict its performance at high discharges. Conventional clearing of the vegetation prior to rainy seasons is only a short term measure as re-growth occurs in a matter of a few weeks.

A more permanent measure to overcome the problem would be to excavate an approach channel along the length of the weir to give deepwater in front of the weir which would restrict vegetation growth. A similar channel could be excavated on the downstream side. Periodic re-excavation and clearance would still be required as the channel silted up but would be considerably less than required at present. However details of the design of the weir have not been found and therefore it is not known whether this would risk undermining the foundations of the structure. Another alternative would be to line the approach to the weir with concrete which would restrict vegetation growth. Silt would gradually be deposited over the concrete which would result in vegetation growth. Periodic removal of this silt would be required but maintenance would be considerably less than is required at present. The cost of concrete lining such a long length would be considerable. The most cost effective method of construction may be to use grout filled mattresses. These are large geotextile mattresses which are pumped with concrete grout to form a lining. A combination of the two options may be possible if excavation of a channel right to the edge of the weir crest would undermine its foundations.

Only very rough costs of the works can be estimated at this stage based on visual inspections of the weir. It is estimated that of the order of 160,00 cubic yards (120,000 m³) of material would require excavation to clear the upstream and downstream approaches to the weir. The material would need to be disposed of away from the weir which would introduce additional costs. The overall cost is estimated to be about G\$ 41 M (US\$ 205,000). Lining of the bed immediately upstream and downstream of the weir and excavation of a channel to the end of the lining is estimated to cost about G\$ 365 M (US\$ 1.8 M). The nature of the lining works means that specialist contractor input would be required from an international contractor.

### Construction of overtoppable embankment sections

If the modelling of the conservancy identifies the need for additional flood relief an alternative to constructing new flood relief structures, put forward by Mr Wagner the Dams Specialist, was the construction of overtoppable dam sections. These would be sections of the existing conservancy dam which would be constructed with a slightly lower crest level than the rest of the dam and whose crest and downstream face would be protected to resist erosion due to overtopping without failure. At high flood levels these would overtop before the rest of the dam and act as a safety valve. They would need to be constructed in locations where the release of water would not cause significant damage. This suggests that they would either need to be located on the western side of the conservancy around Waramia or on its eastern flank around Potosi.

The length and crest level of such sections would need to be assessed as part of the conservancy modelling. In order to make an initial guess of their length and hence cost it has been assumed that they would be designed to overtop at the same level as the 8,000 ft weir, i.e. they would have a crest level of 18.684 m GD (61.3 ft). It has been assumed that they would be designed to provide a discharge of 68 m³/s at a conservancy water level of 18.898 mGD (62.0 ft GD), which is nominally the highest crest level of the conservancy dam. Such a discharge is the same as that provided by Waramia Sluice. Under these conditions a 600 m length of overtoppable embankment would be required. The flow velocities on the rear embankment slope resulting from such a design would be about 3-4 m/s, assuming a slope gradient of about 1 in 4. Such velocities would require reinforcement of the embankment surface to prevent erosion. Reinforcement with a three-dimensional geotextile grid should be sufficient with such flow velocities rather than the use of say concrete blocks. The geotextile grid would reinforce the vegetative layer. The cost of such an embankment is estimated to be of the order of G\$ 117 M (US\$ 590,000).

### Construction of additional flood relief structure

The additional modelling of the conservancy may identify the need for additional flood relief structures. Currently, it is only at very high water levels, at water levels that threatens the dam safety, that significant flood relief discharge is possible. Additional flood relief discharge at lower conservancy water levels could therefore significantly improve safety. Such flood relief would need to be provided by a gated structure of a similar type to the Naamryck Relief or the Waramia Relief Sluice. The structure would need an adequate outfall channel to discharge flood water safely. It may be possible to site such a structure adjacent to an existing relief structure and combine their discharges into an enlarged existing channel. In order to come up with a budget cost for such works the following assumptions have been made:

- it would be twice the width of Naamryck or Potosi sluices
- a new relief channel would be excavated
- it would be located within about 2 km of a major river (Essequibo or Demerara) for outfall of the relief channel

The cost of an additional relief structure is estimated at about G\$ 67 M (US\$ 340,000).

### **Modification of existing structures**

The Hubu, Maripa and Salem main drains run between the conservancy and the Essequibo and are used to drain agricultural land between the two. Modification of these channels for flood relief of the Conservancy may be possible. However the impact on drainage of using these for conservancy flood relief would have to be investigated to avoid the risk of discharges from the conservancy causing flooding downstream. It would require new relief structures on the conservancy and probably enlargement of the existing drains. At this stage it is not possible to develop the option further but should be considered as an option if additional flood relief is shown to be required. It appears likely that the cost of such an option would be of a similar magnitude to a new relief structure and a cost of G\$ 67 M (US\$ 340,000) has been assumed.

### **Assumed Works Required**

In order to budget for construction works it is necessary to assess the combination of measures that are likely to be recommended in the short and medium term. Four possible situations have been considered in the table below:

- 1. Short Term to Medium Term Works for some quick wins to improve safety before the next rainy season
- 2. Medium Term to Long Term Works A a possible mix of medium term works additional relief rather than improvements to the 8,000 ft weir
- 3. Medium Term to Long Term Works B a possible mix of medium term works improvements to existing relief structures, particularly the 8,000 ft weir
- 4. Upper estimate likely upper estimate on works that may be recommended

The two medium term options have similar magnitudes of cost (between G\$ 830 and 1020 M) and therefore a cost of Medium Term/Long Term Works of G\$ 900 M (US\$ 4.5 M) has been adopted.

Potential Works		Range of Poten	tial Options (G\$ M	(I)
	Low cost/short term	Best estimate A - medium term	Best estimate B - medium term	Upper estimate
raising of low areas of crest along the dam	9.7	9.7	9.7	9.7
Completion of Potosi Relief Channel	20	20	20	20
widening internal waterways between Naamryck and Waramia	59.2 (clearing only)	578.4 (clearing and excavation)	578.4 (clearing and excavation)	578.4 (clearing and excavation)
Repair of Naamryck Tail Sluice	5.8	5.8	5.8	5.8
improving the hydraulic conditions at the 8,000 ft weir	41(excavation only)	41 (excavation only)	406 (excavation and concrete lining)	406 (excavation and concrete lining)
construction of over- toppable embankment sections	Not carried out	117	Not carried out	117
construction of an additional relief structure	Not carried out	67	Not carried out	67
modification of other existing structures and channels for relief	Not carried out	Same-cost alternative to new structure	Same-cost alternative to new structure	Same-cost alternative to new structure
Total	135.7	838.9	1019.9	1203.9

### Package Nr 02: East Demerara Conservancy Improvements

### **Background**

The East Demerara Conservancy in Region 4 was constructed in the 1880's to provide flood protection and water supply to the coastal area of Region 4. It has a total catchment of 582 km<sup>2</sup>, the conservancy itself covers an area of about 335 km<sup>2</sup> at a typical water elevation of 17.53 mGD (57.51 ftGD). The conservancy dam runs for some 42 miles. It provides flood protection to an area of some 470 km<sup>2</sup> (120,000 acres) and a population of about 300,000.

In the January 2005 floods the conservancy dam was not breached. However significant overtopping did occur. Comparison of flood levels with a crest level survey undertaken by the Land and Surveys Commission in 2005 suggests that 10 % of the length of the dam was overtopped [1]. It is a matter of extreme good fortune that such overtopping did not result in a major breach. The January 2005 flood highlighted the need for rehabilitation of the conservancy dam to an acceptable minimum standard.

Other than its low crest level the East Demerara Conservancy dam is known to be in a very poor structural condition. This is confirmed by inspections carried out by Mr Chris Wagner, Dams Specialist to the TFIR [2] and recent inspections have confirmed significant longitudinal cracking, slumps and slippages. Its poor condition has been known for many years, e.g. from the 1960's:"flood control of the EDWC continues to be an anxiety", "obsolescent Conservancy", [5] Raising of the dam at that time was considered but rejected as one of "doubtful technical and economic feasibility".

The dam currently has little or no freeboard during floods and has insufficient capacity during droughts. In summary:

"The present Conservancy dam does not meet internationally recognised standards with respect to safety of impounding reservoirs....the risks they pose in the event of failure are considerable...potential risk to life, major economic disruption and loss of primary existing source of domestic water supply" [2]

### Aims and Objectives of the Intervention

The aim of the intervention is to raise the standard of the conservancy's dam and flood relief structures up to an acceptable minimum standard

The objective of the intervention is to implement a number of flood control works to meet the above aim. These works will include a combination of the following:

- Re-construction of the dam between Non Pareil and Flagstaff on a new alignment either immediately downstream or along the crown dam
- Rehabilitation of sections of the dam between Nancy Stop Off and Non Pareil and between Flagstaff and Maduni if their stability is found from analysis to be less than satisfactory
- Construction of MMA Stage III to improve flood control and water supply in the EDWC to obviate the need for re-construction of the EDWC dam.

- Construction of an additional flood relief structure subject to confirmation from modelling and feasibility design
- Other flood relief works e.g. clearing of internal waterways, identified during modelling and feasibility design

### **Benefits of the Intervention**

This intervention will result in improved flood control on the East Demerara Conservancy. The benefits of improved flood control on the East Demerara Conservancy arise from the reduction in the risk of dam breaching and overtopping leading to the following benefits:

- reduced the risk of loss of life to people in Region 4
- reduced risk of flood damage to agricultural land
- reduced risk of flood damage to infrastructure in Region 4 (roads, D&I systems, power, telephone, sewage, hospitals, schools
- reduced risk of flood damage to residential property and contents
- reduced risk of damage to businesses
- reduced risk of health problems arising from flooding
- confidence to live, work and enjoy life
- confidence to invest in the Region

Quantification of the direct and indirect economic benefits of the intervention is beyond the scope of this plan however these benefits will affect will affect a significant number of people over most of the coastal strip of Region 4.

### **Potential Works**

# New Dam Between Non Pareil and Flagstaff

The March 2005 Inspection identified the EDC dam between Non Pareil and Flagstaff a distance of 8-9 miles (14 km) as being in a very poor condition. It was considered that the existing dam was so severely damaged by historic slips, poor maintenance and deep excavations directly at the upstream and downstream toes, that remedial works to this structure would be costly and difficult, with the view that an entirely new dam downstream would be more appropriate.

The existing dam is narrow, re-construction of the dam on the same alignment as the existing dam is constrained by a deep (10 feet or more in places) borrow trench on the downstream side and perimeter channel of the conservancy on the upstream side. Re-construction would therefore require considerable filling out on one or both sides. In addition the dam is founded on weak pegasse soils and has suffered extensive cracking and slippages. Hence the conclusion that a new dam is preferred to reconstruction.

Construction of a new dam a short distance downstream could be constructed to current water impoundment dam standards. However it would still be founded on pegasse. Thus an alternative, construction along the crown dam should be considered. A new dam would require construction of new head regulators along that section of dam.

It is understood that the crown dam pre-dates the conservancy and is really a series of dams each the upstream polder dam of a plantation. The dams still have some function, providing a secondary small conservancy for each village, used particularly in times of drought. The borrow trenches running upstream of the dams also act as the irrigation distribution system from a head regulator on the EDWC to each villages' middlewalk (canal). The crown dam is in a variable condition and does not exist in some places. Re-construction of part of the crown dam has been carried out in 2005 over about a 5.8 km section. The land between is mainly savannah and used in many places for cattle grazing.

Construction of a new dam along the crown dam would require the construction of flank embankments back to the rest of the conservancy dam, a distance of about 1.5 km. It would also require the construction of a significant number of new head regulators, generally one for each village. To avoid too many head regulators passing through the main dam an irrigation distributary system would probably be needed downstream of the main dam to distribute irrigation water to each village (in a similar manner to the current situation). The material excavated to create this new canal system could be used for borrow for the main dam.

Possible pros and cons of the alternatives, along with MMA Stage III (which is described later in this section) include:

Pro/ Con	Replacement North- East Dam	Crown Dam alternative	MMA Stage III New Conservancy
Advantages	No agricultural land lost downstream	Easier to build (on clay)	No agricultural land lost downstream
	No change in operating regime?	Probably cheaper overall	Improves reliability of water supply as well as flood control
		Increase in water storage upstream	
		Possibly quicker to build	
Disadvantages	Probable foundation on pegasse	Loss of agricultural land	More expensive
		Added cost of wing embankments and new head regulators	Probably slower to secure funding and implement

The cost of a new dam is difficult to estimate as it is strongly dependent on a number of highly ill defined and uncertain factors in particular ground levels along the alignment, soil conditions and the precise scope of works required.

Nevertheless two budget estimate has been prepared based on two sets of slightly different gross assumptions:

### Conservative best estimate:

- typical ground levels along the dam alignment are at 15.85 mGD (52.0 ft GD)
- the crest level is at 18.3 mGD (60.0 ft GD)
- the crest width is 4.6 m (15 ft) and the side slopes are at 1:2.5
- structural geotextile would be used at base level and mid-height to provide strength over the weak foundation soils

### Optimistic Best Estimate – as above except:

- typical ground levels along the dam alignment range from 15.85 to 16.76 mGD (52.0 to 55.0 ft GD) in accordance with the ground levels indicated on maps in reference [6]
- structural geotextile would be used at base level only

The broad-brush cost estimate based on these assumptions ranges from G\$ 1,827 to 2,536 M (US\$ 9.1 to 12.7 M). The average of these two figures G\$ 2,182 M (US\$ 10.9 M) has been adopted.

# Rehabilitation of sections of the dam between Nancy Stop Off and Non Pareil and between Flagstaff and Maduni

Though the dam between Nancy Stop Off and Non Pareil and between Flagstaff and Maduni is in a better condition than Non Pareil and Flagstaff there are nevertheless doubts about both its stability and crest elevation.

Stability analysis is required to determine whether its stability is less than required for an impounding dam of such significance in terms of economic loss and risk of loss of life. If stability is found to be inadequate remedial works will be required. Such works could include strengthening by construction of a downstream berm, re-grading slopes to a shallower gradient by widening the embankment.

A survey of the crest level is being carried out by Lands and Surveys, however only the section between Nabaclis and Flagstaff (i.e. the section of dam that may be replaced) was available. Therefore the extent of any raising required is unclear.

The scope of these works is not known at this stage. It is considered prudent to allow a contingency of G\$ 150 M (US\$ 750,000) for these works until they can be better quantified.

### **Construction of MMA Stage III**

Construction of MMA Stage III represents an alternative to construction of a new EDWC dam with potential agricultural benefits beyond flood control. The scheme is described in reference [7]. Its principal features comprise:

• a new conservancy dam across the Mahaica River, approximately 23 km (14 miles) long to an average height of 3.7 m (12 ft) and a top level of 22.5 mGD (14 ftGD).

- The Mahaica Control Sluice with a design capacity of about 2000 cusecs (57.1 m3/s)
- The Mahaica Flood Relief and Irrigation Supply Regulator for irrigation supply to the EDWC area, with a design capacity of 1.750 cusecs (50.0 m3/s)
- An additional flood escape sluice to the Demerara river with a design capacity of 4,000 cusecs (115.0 m3/s) at a flood water level of 57.5 ftGD (17.52 mGD)
- An enlarged flood relief channel from the Mahaica Dam to the Demerara river channel (17.5 miles (28 km) long within

A preliminary estimate of the cost of works is given in reference [7] as G\$ 3,800.6 M (US\$ 27.1 M) at 1997 prices. To obtain a very rough non-rigorous approximation of current prices a local annual price increase of 5 % was assumed giving a price increase multiplier of 1.4 and then adjusted by the change in G\$:US\$ exchange rate (140 to 200) giving a cost of G\$ 7,449 M (US\$ 37M) at 2005 prices. A check using the US consumer price index for the period gives a 1.21 uplift for US consumer prices (albeit this is not directly applicable) giving a cost of US\$ 32.5 M (G\$ 6500 M) at 2005 prices. This suggests that a current price of around G\$ 7,000 M (US\$ 35 M) should be assumed for MMA III.

# Construction of additional flood relief structures/improvements to existing relief structures and facilities

Modelling of the conservancy [1] indicates even following Emergency Works to open up Kofi and Cunha Reliefs that an additional 30 m wide flood relief structure is required to pass the 10,000 year flood without encroaching on dam freeboard. NB The modelling indicated that a 1,000 year flood could be passed. Further modelling is proposed (Package 12) to confirm this. This size of structure is similar to the size of the Land of Canaan sluice.

A detailed breakdown of the cost of such a structure has not been made. However, based on engineering judgement, a budget of G\$ 80 M (\$400,000) should be allowed for the structure and G\$ 30 M (US\$ 150,000) for its relief channel, giving a total cost of G\$ 130 M (US\$ 550,000).

### Reconstruction of head regulators

Some of the head regulators along the conservancy dam are in a poor state of repair resulting in leakage which exacerbates flooding. In addition the head regulators represent a weak spot in the dam. Repairs and replacement of a nominal number of five head regulators along the dam is proposed at a cost of G\$ 35 M ((US\$ 175,000).

### Package Nr 03: Georgetown Urban Drainage Improvements

### **Background**

Georgetown suffers from flooding annually. The January 2005 floods caused widespread flooding to Georgetown with many properties flooded, roads were under water, many government offices and businesses were forced to close and many residents had to leave their houses. The depth of flooding was reported [8] to be less than elsewhere in Region 4, of the order of 1 to 2 feet, and of a shorter duration. However with about half the population of Guyana living in and around Georgetown and with the high concentration of businesses, services and infrastructure in the area flooding of Georgetown will have inevitably a significant economic and social impact.

Deficiencies in the drainage system have been known for many years and are evident from a walk along the streets of Georgetown. Georgetown has expanded considerably over the last 50 years but without little corresponding increase in capacity of the drainage system, exceptions being construction of the Kitty pump station in 1968 and the East Georgetown Flood Alleviation Scheme in 1978 [9].

The condition of the drainage system is in a state of disrepair. Outfall sluices are in a poor condition or inoperable, drains are overgrown, silted and obstructed with refuse, culverts are blocked, drains have been filled in, reserves along drains have been occupied making access for cleaning impossible, etc.

The condition of the drainage system was examined as part of a masterplan in 1995 [9]. Since then the overall condition is unlikely to have significantly changed, though particular problems may have changed.

There is no doubt that significant works are required to bring the drainage system back to its design capacity and beyond that there is a clear need to invest significantly in improving the system in the medium to long term to cope with the increased drainage needs of Georgetown. For such infrastructure improvement to be worthwhile will require institutional strengthening of the Engineer's department; commitment by the Government to adequately fund management, operation and maintenance of the system; education of the population of the need to keep drains clear.

### **Aims and Objectives**

The aims of this Package are:

- To increase existing storm capacity from its current less than 1 year standard to its practical maximum of 2 yr standard
- To plan and implement long term improvements to the drainage system to cope with its expansion

The objectives of this package are:

• To undertake a strategic programme of rehabilitation and improvement works in the short, medium and long term focussing on drain cleaning, removal of bottlenecks in the system, rehabilitation of sluices and pump stations and long term improvement works

### **Benefits**

The benefits of the Package will be reduced incidence and severity of flooding in Georgetown giving rise to the benefits described in Chapter 4.

### **Scope of Works**

The Engineer's Department provided a list of priority works to the TFIR in May 2005 with a total value of G\$ 397.5 M (US\$ 1.99 M), see table below. Some of these works were being started using the Council's limited resources. These works covered about G\$ 60.5 M of the total works. Information provided by the Council in May on ongoing and recently completed projects suggested that about G\$ 36.2 M of contracts had been let, with about G\$ 10.5 M expended so far. The works proposed are focussed on emergency rehabilitation – primarily cleaning and desilting main and secondary drains, repairs to sluices and pump stations and replacement of culverts.

The Drainage Masterplan [9] indicated that the potential capacity of the existing system if rehabilitated could cope with a storm of 2 year return period (defined as 88 mm in 12 hours) though its capacity at the time of the masterplan (1995) was considerably less than that. To increase its capacity beyond a storm of 2 year return period would require new infrastructure.

The rehabilitation works proposed in the Masterplan comprise:

- Excavation of outfall channels
- Excavation of primary drains to design cross sections
- Concrete lining of channels at particular locations
- Construction of culverts to link adjacent drainage basins
- Rehabilitation of existing pump stations and outfall sluices

The cost of rehabilitating the main drainage system to a 2 year return period storm standard was estimated in the Masterplan [9] at G\$320 M (US\$ 2.56 M) at 1995 prices. To obtain a very rough nonrigorous approximation of current prices a local annual price increase of 5 % was assumed giving a price increase multiplier of 1.6 and then adjusted by the change in G\$:US\$ exchange rate (125 to 200) giving a cost of G\$ 819 M (US\$ 4.1M) at 2005 prices. A check using the US consumer price index for the period gives a 1.28 uplift for US consumer prices (albeit this is not directly applicable) giving a cost of US\$ 3.3 M (G\$ 660 M) at 2005 prices. This suggests that a current price of around G\$ 750 M (US\$ 3.75 M) should be assumed for rehabilitation of the existing main drainage system. This is about 190 % of the cost of the priority works identified by the Council and thus seems of the right order of magnitude.

Whilst the details of which particular locations in the drainage system require rehabilitation may have changed it is expected that the current scale of rehabilitation required will be similar (if not more).

The cost of rehabilitating the secondary system is not known, so a proportion of the cost of the primary system has been assumed. In the ASP D&I Rehabilitation Feasibility Study the primary system rehabilitation costs were on average around 25 % of the total costs. However use of this proportion is not considered appropriate as that project concentrated on agricultural land where the primary system was in a fair condition but the secondary system was in a very poor condition. It is judged that at this stage rehabilitation of the secondary system should be assumed to be 50 % of the cost of primary system rehabilitation. This gives a cost for secondary rehabilitation of around G\$ 325 M (US\$ 1.9 M). Thus rehabilitation of both the primary and secondary system is estimated to cost around G\$ 1,075 M (US\$ 5.65 M). The implementation of these works has been divided between the Short and Medium Term to give a realistic, achievable work programme for the short term of G\$ 150 M (US\$ 750,000).

As a comparison, the report by Muntz et al [13] suggested costs for rehabilitation of Can \$ 3M (US\$ 2.4 M) for the Primary System, Can \$ 2.5 M (US\$ 2.0 M) for the secondary System and Can \$ 2 (US\$ 1.6 M) for the Tertiary System giving a total of G\$ 1,200 (US\$ 6 M), which compares well with the above estimate.

The cost of long term works to expand the capacity of the existing system cannot be determined at this stage. Work to assess the feasibility of options is required (Package 13). It is not unreasonable to assume that a similar amount is required in the long term for improvements to that allowed in the medium term for system rehabilitation. Therefore a further G\$ 1,075 M (US\$ 5.65 M) has been assumed for long term improvements to Georgetown drainage.

# Packages Nr 4 to 8: Regions 2, 3, 4, 5 and 6 Drainage Improvement Project

### **Background**

Regions 3, 4 and 5 experienced the worst of the flooding in the coastal areas with Regions 2 and 6 being more fortunate that rainfall was significantly lower in those parts of Guyana. In all Regions drainage infrastructure is in need of rehabilitation following years of neglect to varying degrees with Region 2 generally acknowledged to have the better maintained of the Region's systems. The degree of rehabilitation required will depend heavily on the strategy adopted for rehabilitation – in particular the areas chosen for rehabilitation, the priorities between agricultural and settlement drainage and the extent of rehabilitation proposed. Hence only very broad brush cost estimates can be considered based on previous studies and the likely scale of potential investment possible in the short and medium term.

In 2000 a D&I Masterplan was prepared [11] which carried out rapid-reconnaissance inspections of the D&I infrastructure and developed outline costs for their rehabilitation and proposals for a phased programme of rehabilitation. This led under the Agricultural Sector Programme (ASP) to the development of feasibility studies, designs and tender documents for nine areas in Regions 3, 4 and 6 covering over 100,000 acres, references [3] and [4] being just two of a suite of documents produced. The cost of this rehabilitation work was estimated to be about US\$ 17.1 M (Engineer's Estimate). The intention is that these works will be carried out using funds from the IDB loan for the Agricultural Sector Support Programme (ASSP).

### Aims and Objectives

The aims of this Package are:

- To improve drainage to agricultural land and settlements in the coastal area
- To implement long term improvements to the drainage system

The objectives of this package are:

• To undertake a strategic programme of rehabilitation and improvement works in the short, medium and long term focusing on drain cleaning, removal of bottlenecks in the system, rehabilitation of sluices and pump stations and long term improvement works

### **Benefits**

The benefits of the Package will be reduced incidence and severity of flooding in the Regions giving rise to the benefits described in Chapter 4.

### **Scope of Works**

# **Overall Scope**

The scale of potential rehabilitation and modernisation set out in Masterplan for the D&I Declared Areas was US\$ 47.56 M at 2000 prices, about US\$ 54 M at current prices. The costs were evenly spread between Regions 3, 4, 5 and 6 but with the rehabilitation for Region 2 comprising about 2/3 of the cost of other Regions. The table below summarises the investments proposed in the Masterplan.

# Masterplan **Declared Areas**

Region	Earthworks	Structures	Pump Stations	Total	%
2	1.86	1.61	1.4	4.87	14
3	3.08	4.25	0.4	7.73	22
4	3.1	3.48	1.9	8.48	24
5	4.66	0.97	0.6	6.23	18
6	5.2	1.25	1.15	7.6	22
			sub-total	34.91	100
			Less already being done under other		
			projects	-3.5	
•	_	_	sub-total	31.41	
Madarni	in ation				•

_ Modern	isation			
4	2.58	1.45		4.03
5				1
6	4.29		3.51	7.8
			sub-total	12.83
			Design & Supervision	4.32
			Total	19.56

The proportions of the above costs between irrigation and drainage works is not known. Old water control legislation set out the following proportions for setting rates: Flood Control: Primary Irrigation: Secondary Irrigation: Primary Drainage: Secondary Drainage in the ratios 1:2:4:4:6 / 17 suggesting the drainage accounted for about 60 % of the total D&I cost needs. Experience in development of designs for the ASSP confirm this approximate proportion. This suggests that an investment in drainage of over US \$ 30 M is required. However it is clear that before detailed works proposals can be developed an overall drainage and flood control strategy needs to be developed for a consistent approach across the five Regions building on the Masterplan and the ASP work.

### Region 2

About G\$ 20 M (US\$ 100,000) of works is planned in Region 2 under the Immediate Works. A further G\$ 275.9 M (US\$ 1.38 M) has been identified as priority works by engineers in the RDC, though the basis of these proposals has not been reviewed. The works proposed by the RDC are set out below

Programme of Works Proposed by RDC	Cost (G\$M)
South Head, Itribisi Conservancy	4.5
Onderneeming Outfall- timber revetment	7.3
Unu Creek Relief - embankment raising	1.8
La Union - reactivate relief structure	1.4
Capoey - timber revetment	4.5
Capoey Relief Creek - raising of embankment	2.5
Mainstay Relief - desilting drain and raising embankment	2.5
Huis't Dieren - drain excavation, embankment raising	0.22
Huis't Dieren - embankment raising	1.04
Huis't Dieren - desilting relief drain	0.109
Crozier Pump Station replacement and rehabilitation of outfall	
channel	200
Rehabilitation of Itribisi embankment	50
Total	275.9

The scale of works would require them to be carried out under both the Short and Medium Term.

The details of proposed works would need to be developed as part of the strategy proposed for Package 14. At this stage the costs of rehabilitation set out in the Masterplan (excluding modernisation) have been assumed uplifted by 1.13 to current prices. Thus the total rehabilitation cost for Region 2 is estimated to be G\$ 1100 M (US\$ 5.5 M), with G\$ 300 M (US\$ 1.5 M) being carried out in the Short and Medium Term.

### **Region 3**

Significant works were carried out under the Emergency Works. The details of proposed works would need to be developed as part of the strategy proposed for Package 14. At this stage the costs of rehabilitation set out in the Masterplan (excluding modernisation) have been assumed uplifted by 1.13 to current prices. Thus the total rehabilitation cost for Region 3 is estimated to be G\$ 1740 M (US\$ 8.7 M), with G\$ 450 M (US\$ 2.25 M) being carried out in the Short and Medium Term.

### Region 4

Significant works were carried out under the Emergency Works. A further G\$ 207 M (US\$ 1.04 M) has been identified as priority works by engineers in the RDC, though the basis of these proposals has not been reviewed. The works proposed by the RDC are set out below:

Programme of Works Proposed by RDC Region 4			
RDC Project No.	Village Name	Total Contract Length (rods)	Total Contract Value
5.2.3	Annandale	200	1,000,000
5.2.23	Ann's Grove	2,200	7,000,000
5.2.29	Ann's Grove	2,200	7,000,000
5.3.11	Ann's Grove	-	7,000,000
5.3.13	Ann's Grove	100	500,000
5.2.40	Arcadia	370	1,000,000
5.2.9	Bachelor's Adventure	1,000	3,000,000
5.1.17	Bee Hive	2,000	272,000
5.2.1	Beterverwagting	800	3,000,000
5.2.17	Beterverwagting	1,000	4,500,000
5.2.41	Better Hope	1,400	4,300,000
5.1.12	Buxton	2,198	6,594,000
5.2.11	Cove & John	2,364	7,400,000
5.2.34	Craig	100	400,000
5.2.12	Craig Milne	2,200	8,950,000
5.2.13	Craig Milne	-	1,200,000
5.2.24	Crown dam	-	9,000,000
5.2.25	Douch Four	2,200	8,600,000
5.3.14	Douch Four	0	0
5.2.32	Eccles	335	600,000
5.2.20	Enmore	-	4,500,000
5.2.21	Enmore	-	8,000,000
5.3.21	Enterprise	164	328,000

5.3.6	Friendship	_	1,500,000
	Friendship		
5.3.5	Backlands	-	200,000
5.3.9	Golden Grove		
5.3.15	Golden Grove	2,364	7,400,000
5.2.16	Greenfield	-	8,900,000
5.3.12	Greenfield	-	900,000
5.2.30	Herstelling	206	700,000
5.2.31	Herstelling	110	400,000
5.3.4	IMAX	1,800	900,000
5.2.42	La Bonne Intention	1,400	4,300,000
5.2.43	LBI to Success	600	2,000,000
	Lusignan to		
5.2.19	Annandale	1,000	300,000
5.3.20	Melanie	215	430,000
5.3.22	Melanie	150	300,000
5.2.38	Mocha	470	1,050,000
5.2.39	Mocha	940	3,500,000
5.3.1	Nabaclis	2,364	7,400,000
5.3.17	Nabaclis	2,364	7,400,000
5.3.19	Non Pareil	442	884,000
5.2.22	Nootenzuil	250	900,000
5.2.26	Nootenzuil	300	1,200,000
5.2.28	Nootenzuil	250	800,000
5.1.9	Paradise	-	900,000
5.2.5	Paradise	3,000	8,900,000
5.2.37	Pearl	750	3,250,000
5.2.33	Providence	500	1,500,000
5.2.2	Triumph	2,200	8,000,000
5.2.18	Triumph	1,000	4,500,000
5.3.10	Unity	1,583	5,749,000
5.1.18	Victoria	650	884,000
5.2.14	Victoria	2,000	7,400,000
5.2.27	Victoria	1,800	6,900,000
5.3.8	Victoria	26,095	5,219,000
5.3.18	Victoria	,	8,700,000
	TOTAL		207,410,000

In addition it has been proposed that Friendship is another area for consideration in the Short Term. Works there have been estimated to be of the order of G\$ 100 M (US\$ 500,000).

The details of proposed works would need to be developed as part of the strategy proposed for Package 14. At this stage the costs of rehabilitation set out in the Masterplan (excluding modernisation) have been assumed uplifted by 1.13 to current prices. Thus the total rehabilitation cost for Region 4 is estimated to be G\$ 1920 M (US\$ 9.6 M), with G\$ 300 M (US\$ 1.5 M) being carried out in the Short and Medium Term.

### Region 5

Significant works were carried out under the Emergency Works. A further G\$ 200 M (US\$ 1.0 M) has been identified as priority works by engineers in the RDC, though the basis of these proposals has not been reviewed. The works proposed by the RDC are set out below:

Programme of Works Proposed by RDC Region 5	Cost (G\$M)
Biaboo Creek to Grass Hook - rehabilitation of flood embankment	8
Grass Hook to Bara Bara - construction of flood embankment	20
Rehabilitation of Bara Bara Canal from Mahaicony River to First Depth	8
Excavation of Bara Bara Canal from First Depth Mahaicony to Mahaica River	118
Construct head regulator at Bara Bara Vanal : Mahaicony River intersection	10
Construct head regulator at Bara Bara Vanal : Mahaica River intersection	10
Construct head regulator at Bara Bara Vanal : Perth Baiboo River intersection	10
Construct head regulator at Baiboo Creek : Mahaica River intersection	8
Construct head regulator at Perth Baiboo Canal : Washclothes Canal	
intersection	8
Total	200

The details of proposed works would need to be developed as part of the strategy proposed for Package 14. At this stage the costs of rehabilitation set out in the Masterplan (excluding modernisation) have been assumed uplifted by 1.13 to current prices. Thus the total rehabilitation cost for Region 5 is estimated to be G\$ 1400 M (US\$ 7.0 M), with G\$ 300 M (US\$ 1.5 M) being carried out in the Short and Medium Term.

### Region 6

Only about G\$ 16 M (US\$ 80,000) of works is planned in Region 6 under the Immediate Works.

The details of proposed works would need to be developed as part of the strategy proposed for Package 14. At this stage the costs of rehabilitation set out in the Masterplan (excluding modernisation) have been assumed uplifted by 1.13 to current prices. Thus the total rehabilitation cost for Region 6 is estimated to be G\$ 1980 M (US\$ 9.9 M), with G\$ 300 M (US\$ 1.5 M) being carried out in the Short and Medium Term.

### Package Nr 9: Conservancy Maintenance Equipment Contract

### **Background**

Channels through the conservancies allow the passage of water to the relief structures. These channels over time become clogged with sediment and weeds which reduces flow to the relief structures and hence puts the dams at greater risk of overtopping and breaching. Under the Emergency Works significant lengths of waterways were cleared particularly on the EDWC. Further works are recommended in the Short to Medium Term (packages 1 and 2) to continue to clear these key waterways. However to sustain the flood control benefits achieved so far in the Emergency Works and proposed in Medium Term there needs to be a long term programme to ensure the waterways remain clear of vegetation. The issue was studied by the USACE during their visit [12].

Current clearance of waterways is by barge mounted backhoe for excavation and a pontoon mounted front end loader to remove vegetation. These are efficient but cannot keep up with weed growth as well as undertaking other maintenance duties. Additional equipment is therefore needed for adequate maintenance. A range of weed cutting boats offer a dedicated alternative to the current backhoe:front end loader combination and often combine cutting and removal of weeds in one operation.

Experience in Guyana and elsewhere suggests that it is generally more efficient to contract such work rather than purchase and operate the equipment.

### Works

A maintenance contract is envisaged that would secure adequate maintenance of waterways on the conservancies, and potentially with the drainage system elsewhere. Typically such a contract may run for about 5 years to give contractors the opportunity to purchase appropriate equipment, make economies of scale and improve efficiency. The contract would specify annual quantities and timescales for weed clearance. It is proposed that the IRU be responsible for procuring the works potentially with technical assistance in specifying the contract.

The cost of the works contract is estimated to be of the order of G\$ 140 M (US\$ 700,000) depending on the quantities of work proposed.

### Package Nr 10: Infrastructure Rehabilitation Unit

# **Background**

To plan, manage and procure the programme of works, services and goods will require a competent dedicated organisation. It is not considered that there is sufficient capacity within existing government organisations to take on that role as well as carrying out their normal duties. Hence the establishment of an Infrastructure Rehabilitation Unit for that specific purpose is essential. It is proposed to be run along similar lines to the Task Force for Infrastructure Rehabilitation comprising an overarching committee for overall direction and a management team for day to day operation. The duties of the IRU would be:

- To prepare terms of reference for Services
- To prepare tender documents for straightforward Works contracts where the services of a consultant are not required
- To procure and manage the Services and Goods contracts in the programme
- To procure Works contracts and to act as Engineer for implementation of those contracts
- To manage the implementation of the short and medium term programme
- To liaise with donors
- To report directly to donors on the implementation of the programme

Further details of its composition are contained in Chapter 6.

### **Scope of Services**

The services will comprise the employment of staff to run the IRU in the short and medium term along with administrative support staff, transport, office accommodation and running costs. The size of the IRU will vary as workload varies. It is intended that some staff on the Management Team will be drawn from government ministries – NDIB and City Engineer's department, others will be independent consultants such as some committee members whilst others could be drawn from local and international consultants.

It is anticipated that the IRU would comprise:

Position	Comment	Input
Chairman	Senior figure in Guyana	Part-time
Committee Secretary	GoG representative e.g. from NDIB	Part-time
Board Member	Senior figure in Guyana	Part-time
Project Manager	International consultant also acting as	Full time

	Donor's Representative	
Senior engineer	International consultant for specialist advice and/or busy periods	Part-time
Engineers (2-3 depending on workload)	Drawn from ministries, City Engineer's department, local consultants	Full time
Clerical/Support staff	Secretary Drivers (x 2)	Full time
Accountant/administrator	Preparation of accounts and office management	Part-time

The cost of establishing and running the IRU is estimated at G\$ 82 M (US\$ 410,000) for the Short Term and G\$ 224 M (US\$ 1.12 M) in the Medium Term. It may be possible to reduce this depending on whether engineering and support staff and office space are available from government ministries.

# Package Nr 11: Boerasirie Water Conservancy Dam and Flood Relief Design & Supervision

#### **Background**

The Boerasirie Conservancy in Region 3 was constructed in the late 19<sup>th</sup> century and extended to its current design in the 1950s to provide flood protection and water supply to the coastal area of Region 3. It has a total catchment of 436 km², the conservancy itself covers a vast area of about 254 km² at the elevation of its main spillway crest. The conservancy dam runs for some 35 miles.

In the January 2005 floods the conservancy dam was not breached. However overtopping to a shallow depth did occur primarily along low areas of the north east dam between Leonora and Naamryck and it is a matter of extreme good fortune that such overtopping did not result in a major breach. These areas are known to be low and have experienced overtopping during floods in recent years. As in 2005, this overtopping fortunately did not cause breaching. Temporary repairs using timber had been carried out following those floods. Part of the low area have subsequently been built up under the Emergency Work, however only the section between Leonora and Tiger Dam could be completed in the time available (about 5.8 km) and some sections of the dam remain low (about 4-5 km). A crest level survey of the dam is not available, other than between Leonora and Naamryck, to identify the extent of further raising required.

The January 2005 flood emphasised the need for effective management of the conservancy and to do so requires a better understanding of its hydraulic response to rainfall events. It also highlighted the need for rehabilitation of the conservancy dam to an acceptable minimum standard.

Other than its low crest level the Boerasirie Conservancy dam is generally acknowledged to be in a reasonable structural condition. This is confirmed by inspections carried out by Mr Chris Wagner, Dams Specialist to the TFIR [2] and also by Mr Andrew Kirby in 2003/2004 under the Agricultural Sector Programme (ASP).

Dr Robin Wardlaw carried out hydrological and water resource analysis of the conservancy under the ASP [3] and subsequently undertook preliminary modelling of the conservancy for the TFIR, the latter being described in the Report on Conservancy Flood Management Modelling [1]. Analysis of water level records from the January 2005 flood showed that water levels in much of the conservancy (from Naamryck round to Potosi) were considerably higher than water levels at the western end of the conservancy (Waramia) where the major flood relief structures are located. This suggests that internal conservancy waterways between the two are constricting flow and that the conservancy is not getting the full benefit of the western relief structures (Waramia Relief Sluice and the 8,000 ft weir). The modelling showed that the conservancy does not act as a level pool of water. The Report also highlighted the fact that the 8,000 ft weir is not acting at its design capacity due to vegetation growth. This, along with the restricted waterways led to the situation identified in the report that "were the weir functioning properly the Boerasirie Conservancy would have been able to accommodate the January 2005 flood without overtopping".

The Report on Conservancy Flood Management Modelling [1] recommended pseudo-2 dimensional modelling of the conservancy in order to determine the size of internal waterways required to pass flow to the relief structures. This would require data on the conservancy from hydrographic survey. The modelling would also allow determination of the need for additional or modified relief structures. The report also recommended an assessment of whether it is feasible to adequately maintain the 8,000 foot weir to its design discharge or whether additional flood relief capacity is required.

#### Aims and Objectives of the Intervention

The aims of the intervention are twofold:

- to allow better water level management of the conservancy by the BWCB
- for the Government of Guyana to be in a position to procure the works required to raise the standard of the conservancy's dam and flood relief structures up to an acceptable minimum standard

The objectives of the intervention are:

- to have sufficient hydrographic survey data to undertake reliable modelling of the conservancy
- to determine the required design cross section of internal waterways to evacuate flood water to the relief structures
- to determine the requirements for adequate flood relief
- to have sufficient crest level data to allow the design of dam raising works
- to prepare designs for dam raising
- to prepare designs for excavation of internal waterways
- to prepare designs for modifications to existing relief structures or the design of new structures (if required)
- to prepare tender documents for the works identified
- to supervise those works to ensure value for money

#### **Benefits of the Intervention**

The benefit of the intervention will arise from the sound technical assessment of flood control in the conservancy. This will allow investment in flood control to be prioritised and targeted at the highest need and greatest benefit. It will avoid the construction of unsuitable or inadequate works and avoid the waste of investment in works that are not needed or are of low priority.

These Services are required to achieve the benefits of improved flood control on the Boerasirie Conservancy (see Package Nr 1). The benefits of improved flood control on the Boerasirie Conservancy arise from the reduction in the risk of dam breaching and overtopping which would lead to significant risk of loss of life and extensive economic loss. Overall benefits are those described in Chapter 4.

#### **Services Required**

#### **Topographic Survey**

Topographic survey along the crest of the dam is required to determine which sections of the dam require raising and by how much. A survey on the East Demerara Conservancy by Lands and Surveys is partially complete. The EDC survey comprised spot levels on the crest at 300 ft (100m) intervals with the level of temporary bagwork walls also identified. A similar survey for the Boerasirie Conservancy is proposed.

The total length of the dam is approximately 56 km (35 miles). The section of dam between Leonora and Naamryck (9,900 m, 32,400 ft) has already been surveyed at 100 foot intervals prior to construction of dam raising works along that section. The length of the dam to be surveyed is therefore approximately 46 km. Some section of the dams, particularly the western flank (Leonora to Waramia) and the eastern end (Spillway to Potosi) are quite heavily bushed and there progress will be slower than elsewhere. The cost of survey is estimated to be G\$ 1.7 M (US\$ 8,500). The survey could be procured by the IRU on a lump sum basis from local surveyors or consultants. An alternative would be a direct appointment negotiated with the Land and Surveys Commission as was carried out under the Emergency Works.

# **Hydrographic Survey**

Hydrographic survey is required within the conservancy to provide data for conservancy modelling. Two types of survey would be carried out: topographic survey and hydrographic survey using echo sounding. The survey should be specified and managed by the conservancy modelling team.

Topographic surveying would comprise taking a series of sections through the conservancy to determine general ground levels. To obtain a representative ground profile about 10 sections totalling some 100 km in length would be required. This would be carried out across swampy terrain with significant bush cutting required for sight lines. It may be possible to survey parts of the conservancy using GPS though the degree of tree cover in many parts of the conservancy would prevent its use throughout. However it is also understood that there may be no high accuracy topographic survey type GPS equipment in Guyana at present. Handheld GPS, which is available, could be used to establish grid co-ordinates (i.e. location) to within sufficient accuracy (say +/- 5 m) but would probably need to be combined with conventional topographic levelling for sufficient accuracy in elevation. Other ground surveying techniques such as low level laser (LIDAR) survey which can be carried out from small planes and cover large areas such as the conservancy is unlikely to be appropriate as its signal would be interrupted by vegetation cover and give false elevation readings. All relief structures would also need to be levelled in and their dimensions measured accurately. The cost of survey is estimated to be G\$ 7.2 M (US\$ 36,000).

Hydrographic surveying would survey the main internal waterways of the conservancy so their hydraulic behaviour can be modelled. This could be carried out by conventional soundings of the waterways to obtain representative cross sections at say 500 - 1000 m intervals. An alternative would be to use echo sounding which would provide much more data and would be quicker to achieve. Sea Defence's echo sounder and boat has been used during the Emergency Works to survey parts of the waterways in the East Demerara Conservancy and it is recommended that this is used on the Boerasirie. It is estimated that up to about 100 km of waterways would be surveyed. The cost would need to be agreed with Sea Defence. The cost for provision of vehicle, boat, equipment, survey team and fuel is estimated to be of the order of G\$ 2.0 M (US\$ 10,000).

#### Flood Modelling

Flood modelling would require the construction of a computational model of the conservancy. This would use data from the hydrographic survey and would be combined with the preliminary modelling carried out by Dr Wardlaw and the modelling team. It is envisaged that the model would be pseudo-2 dimensional comprising the internal waterways modelled as channels interlinked with each other by storage cells which would represent low ground in the conservancy between the channels with water spilling into and out of the storage cells from the waterways and rainfall within the conservancy represented by inflows into the storage cells. The hydraulic performance of the relief structures and boundary conditions have already been developed [1]. A model of the existing situation would be developed and calibrated against the January 2005 floods. Options for improvements would then be modelled to determine: the impact of improving flow conditions at the 8,000 ft weir, the required width of waterway between Naamryck and Waramia, required dimensions of an additional relief structure, required dimensions of an overtoppable embankment as well as combinations of the above options.

The flood modelling could be carried out independently of the design of the improved flood control measures however it would be better if it were integrated into the design process as the development of designs will be an iterative process.

During the Emergency Works NDIB engineers and engineers of some local consultants were trained by Dr Wardlaw and Mr Anthony Badcock in hydraulic modelling using the software program HYDRO-1D. The East Demerara Conservancy has been modelled using this software as has the initial modelling of the Boerasirie Conservancy so for continuity it is recommended that this initial work is built upon. It is recommended that the modelling is carried out by Dr Wardlaw and Mr Badcock in collaboration with the local engineers already trained. It is recommended that they are also involved in preparing the specification for the hydrographic survey to ensure adequate but not excessive data is collected.

The cost of flood modelling is estimated to be G\$ 5.0 M (US\$ 25,000)

#### **Design and Tender Documents for Improved Flood Control Measures**

The design of improved flood control measures would focus on the following options:

- improving the hydraulic conditions at the 8,000 ft weir
- widening the waterway between Naamryck and Waramia
- construction of over-toppable embankment sections

- construction of an additional relief structure
- modification of other existing structures and channels for relief e.g. the use of Salem, Hubu or Maripa Main Drains or the abandoned sluice at Potosi.
- raising of low sections of embankment

A combination of options may present the most cost effective solution. An outline design and budget cost for each option would be developed along with an assessment of its benefits for flood control. This would lead to the agreement of a preferred option which would be developed into a detailed design. Tender documents would be prepared for the preferred option.

It is recommended that these services are procured by competitive bidding by international consultants working in association with local consultants. The cost of design services is estimated to be G\$ 28 M (US\$ 140,000).

#### Package Nr 12: Design of East Demerara Conservancy Improvements

#### **Background**

The northern part of Guyana suffered exceptionally unusual very heavy rainfall in January and February of 2005. This rainfall was considered to have a return period of in excess of 1000 years and led to significant flooding in areas in and around the capital Georgetown. The extreme rainfall also led to concerns about the risks of overtopping of the East Demerara Water Conservancy Dam (EDWC), resulting in its potential failure. Subsequent assessment of these dams by an expert from UNDP indicated that, irrespective of the risks of overtopping, lengths of these dams were poorly constructed or due to lack of maintenance over time had questionable integrity.

The rehabilitation of the conservancy dams was at the initial assessment stage envisaged to be undertaken in three phases:

- Emergency Works up to the end of May/June to ensure that the conservancy dams would not be at risk of overtopping, leading to possible failure, in the coming (2005) wet season;
- Medium Term Works, targeting those aspects and lengths of the dams which were considered to be at most risk of potential failure due to overtopping or slope instability;
- Long Term Works to ensure the long term integrity of the conservancy dams.

As part of the study of the Emergency Works, a dams specialist undertook an inspection of the conservancy dams [2]. A plan showing the location of the conservancy dams is given in Appendix B. This inspection indicated that lengths of the conservancy dams may or was likely to have marginal stability. The most critical conservancy dam was considered to be the North-East Dam, with a length of about 8 miles between Non-Pareil and Flagstaff. Previous large slope failures had occurred in specific locations along this dam and deep excavations at the (upstream and) downstream toes of this dam also raised considerable concerns about its integrity.

In addition, due to previous slips, there were also doubts about the integrity of both the North Dam between Nancy Stop-off and Non-Pareil, and the East Dam between Flagstaff and Maduni Relief Sluice.

The concern with respect to these conservancy dams relates to the major consequences in the event of a failure of any length of the dams. These consequences are the potential loss of life and major economic consequences in terms of downstream flooding and loss of water both for irrigation and the main source of Georgetown's domestic water supply. In this context the March 2005 Inspection [2] indicated that the dams did not meet recognised international standards in relation to both their importance and also risk to life.

#### Aims and Objectives of the Intervention

The aims of the intervention are twofold:

• to allow better water level management of the conservancy by the EDWCB

 for the Government of Guyana to be in a position to procure the works required to raise the standard of the conservancy's dam and flood relief structures up to an acceptable minimum standard

The objectives of the intervention are:

- to have sufficient hydrographic survey data to update the preliminary modelling of the conservancy
- to determine the requirements for adequate flood relief either in terms of new/rehabilitated structures or additional excavation of internal waterways to evacuate flood water to the relief structures
- to have sufficient site investigation data to undertake a reliable assessment of the stability of the conservancy dam
- to assess the feasibility of dam reconstruction between Non Pareil and Flagstaff along different alignments
- to broadly assess the likelihood and feasibility of implementing the Mahaica-Mahaicony-Abary (MMA) Project Phase III, to obviate the need for dam re-alignment
- to have sufficient site investigation data to undertake the feasibility assessment of dam realignment
- to prepare designs for improving the stability of the existing dam (if required)
- to prepare designs for excavation of internal waterways, for modifications to existing relief structures or the design of new structures (if required)
- to prepare tender documents for the works identified

#### **Benefits of the Intervention**

The benefit of the intervention will arise from the sound technical assessment of flood control in the conservancy. This will allow investment in flood control to be prioritised and targeted at the highest need and greatest benefit. It will avoid the construction of unsuitable or inadequate works and avoid the waste of investment in works that are not needed or are of low priority.

This intervention is required to achieve the benefits of improved flood control on the East Demerara Conservancy (see Package Nr 2). The benefits of improved flood control on the East Demerara Conservancy arise from the reduction in the risk of dam breaching and overtopping leading to the following benefits:

- reduced the risk of loss of life to people in Region 4
- reduced risk of flood damage to agricultural land
- reduced risk of flood damage to infrastructure in Region 4 (roads, D&I systems, power, telephone, sewage, hospitals, schools

- reduced risk of flood damage to residential property and contents
- reduced risk of damage to businesses
- reduced risk of health problems arising from flooding
- confidence to live, work and enjoy life
- confidence to invest in the Region

#### **Scope of Services**

#### General

The Short Term Works should be considered as a first stage of the Medium to Long Term rehabilitation of the conservancy dams and any proposed works for the Short and Medium Term should link into any Long Term measures. As a result the studies and designs to be carried out should include sufficient examination of the most favourable long term options to the extent to ensure that there is no reciprocation or later redundant structures. In this context Medium to Long Term solutions identified to date include:

- Construction of replacement new dam downstream of existing dam, Non Pareil to Flagstaff;
- Reducing the storage requirements, and hence the water loadings on the dams, by the development of the Mahaica-Mahaicony-Abary Stage II & III Project involving new storage to the south-east of the existing conservancy.
- Rehabilitation or reconstruction of all the conservancy dams as may be appropriate dependent on stability analyses;
- Improving flood relief

These solutions are inter-related and to develop the most appropriate combination of solutions will require the collection of data, assessment of the feasibility of the solutions and preparation of designs. It is therefore proposed to divide the services into the following items/phases:

- Topographic survey
- Site investigation
- Feasibility study
- Detailed design and tender documents

# **Topographic Survey**

Topographic survey of the dam crest level has been undertaken by the Lands and Surveys Commission.

Cross—section survey of the existing dam between Non Pareil and Flagstaff is required to provide data to establish the extent of the existing slips and excavations at the upstream and downstream toes and thus the detailed extent of dam that needs to be replaced. This would comprise cross sections at every 300 ft intervals. This interval should reduce where known significant slips have occurred or where there are deep excavations at the upstream and downstream toes. The cross section surveys should extend for 80 ft upstream and downstream of the existing centreline of the dam.

A similar topographical survey should be undertaken of the Crown dam between Non Pareil and Flagstaff as data for feasibility and design of a replacement embankment. The survey should also include the alignments of the required wing embankments to tie into the existing conservancy dam.

A similar topographical survey of the dam between Nancy stop off and Non Pareil and between Flagstaff and Maduni should also be carried out as data for assessment of the stability of these dams. Cross sections at 600 ft intervals, except at known locations of slips or movement where a closer spacing should be adopted.

The cost of the above topographic surveys of the dam is estimated at G\$ 3.8 M (US\$ 19,000).

Hydrographic survey is required within the conservancy to provide data for conservancy modelling. Two types of survey would be carried out: topographic survey and hydrographic survey using echo sounding. The survey should be specified and managed by the conservancy modelling team.

Conventional surveying would comprise taking a series of sections through the conservancy to determine general ground levels. To obtain a representative ground profile about 10 sections totalling some 100 km in length would be required. This would be carried out across swampy terrain with significant bush cutting required for sight lines. It may be possible to survey parts of the conservancy using GPS though the degree of tree cover in many parts of the conservancy would prevent its use throughout. However it is also understood that there may be no GPS equipment in Guyana at present. Handheld GPS may be a low accuracy option. Other ground surveying techniques such as low level laser (LIDAR) survey which can be carried out from small planes and cover large areas such as the conservancy is unlikely to be appropriate as its signal would be interrupted by vegetation cover and give false elevation readings. All relief structures would also need to be levelled in and their dimensions measured accurately. The cost of survey is estimated to be G\$ 7.2 M (US\$ 36,000).

Hydrographic surveying would survey the main internal waterways of the conservancy so their hydraulic behaviour can be modelled. This could be carried out by conventional soundings of the waterways to obtain representative cross sections at say 2 km intervals. An alternative would be to use echo sounding which would provide much more data and would be quicker to achieve. Sea Defence's echo sounder and boat has already been used during the Emergency Works to survey parts of the waterways in the East Demerara Conservancy and it is recommended that as part of the Short Term Measures that the survey is extended within the Conservancy. It is estimated that up to about 100 km of waterways would be surveyed. The cost would need to be agreed with Sea Defence. The cost for provision of vehicle, boat, equipment, survey team and fuel is estimated to be of the order of G\$ 2.0 M (US\$ 10,000).

All the above topographic survey works should be carried out for the feasibility study. Additional topographic survey would be required during detailed design but provisional amounts for this have been included within the costs for detailed design.

#### **Site Investigation**

A comprehensive programme of hand augering along the potential dam alignment is required for the feasibility study as part of the assessment of the new dam alignment to avoid or minimise the presence of pegasse (peat) in the dam foundation. Tender documents for this work have already been prepared under the Emergency Works. The cost of this Works is estimated at G\$ 11.9 M (US\$ 59,500).

Site investigation is also required for the feasibility study to establish soil strata and strengths in order to undertake an assessment of the stability of the existing dam. A programme of boreholes in the crest and downstream toe followed by laboratory testing is proposed. Tender documents for this work have already been prepared under the Emergency Works. The cost of this Works is estimated at G\$ 12.6 M (US\$ 63,000).

During detailed design further site investigation may be required to supplement the information obtained. Provisional amounts for this have been included within the costs for detailed design

#### **Feasibility Study**

The feasibility study would cover the following four aspects:

- Assessment of the options for replacement of the EDCW dam between Non Pareil and Flagstaff
- Assessment of the stability of the dam between Nancy stop off and Non Pareil and between Flagstaff and Maduni
- Assessment of the need for additional flood relief
- Supervision of the topographic and site investigation

Leading from the first three aspects would be the identification of a costed programme for the rehabilitation/improvement of the EDWC.

The cost of the feasibility study is estimated to be G\$ 24 M (US\$ 120,000)

# **Options for Replacement of Dam (Non Pareil to Flagstaff)**

The March 2005 Inspection identified the EDC dam between Non Pareil and Flagstaff as being in a very poor condition. It was considered that the existing dam was so severely damaged by historic slips, poor maintenance and deep excavations directly at the downstream toe, that remedial works to this structure would be costly and difficult, with the view that an entirely new dam downstream would be more appropriate.

However the new dam may not need to extend over the full length between Non-Pareil and Flagstaff depending on the extent of the existing slips and downstream excavations. This will need be established using data from the topographical surveys.

The most appropriate alignment for a new dam would be established based on the topographic survey of the existing dam and the crown dam and the proposed hand augering.

Since the March 2005 inspection it has been suggested that there might be considerable benefit in aligning the replacement for the existing North-East conservancy dam further downstream along or close to the line of the existing Crown Dam, (which is understood to be mainly founded on clays without the problems of pegasse) and tying this into the existing EDWC embankments system with long wing embankments.

In addition a third option has been raised which is to reduce the water loading on the EDWC dam by construction of a new conservancy upstream. The new conservancy would provide increased storage of water for irrigation and would thus allow water levels in the EDWC to be held at a lower level than at present. This would go a long way to alleviating the two problems of the EDWC: unreliable irrigation supply in dry years and a low standard of flood control in wet years. The concept was proposed at least as far back as the 1950s and 1960s as the third stage of the Mahaica-Mahaicony-Abary Water Control Project [5], known as MMA Stage III. The other two phases are primarily agricultural expansion projects. Stage I, control of the Abary River to develop land between the Mahaicony and Berbice Rivers was completed in the 1980s. It should be noted that Stage III does not depend on the prior implementation of Stage II. The Stage II and III proposals were reviewed and updated in the 1990's as a project profile report to the Inter-American Development Bank [7] but have not received funding. It should be noted that even with the construction of MMA Stage III the EDWC would still be major water retention reservoir and it will still require significant rehabilitation works to improve its condition. Whether this would still require a new dam between Non Pareil and Flagstaff is not clear at this stage without further investigation.

Thus there are three broad alternatives to be considered: the selection of the final alignment will depend on a combination of technical considerations (costs, foundation requirements, ease of construction, speed), operational and associated flood risk aspects and environmental impacts (loss of agricultural land). The mechanism for making the necessary decisions needs to be established.

This stage of the services will include:

- Assess the technical feasibility of (1) a new embankment downstream of the North-East Dam; and (2) an alternative dam and associated wing embankments involving the downstream Crown Dam, based on the results of initial hand auger exploration work and the topographic survey work. This study will also take into account the loss of farming land, as the location is moved further downstream from the existing North-East Dam.
- Broadly review and establish whether MMA Stage III is a feasible long term alternative to a
  new dam, identify the risks and timescale for implementation and carry out a qualitative
  comparison with the other two options
- Cost the three alternatives, including the alternative arrangements for linking into this new dam to the adjacent conservancy dams, including any future storage to the south-east.
- Evaluate the three alternatives in terms of technical, construction, costs and operational considerations (including any loss of agricultural land) and recommend an alignment on technical grounds. Evaluation of MMA III should be primarily on the basis of existing information rather than further assessment or design.

#### **Stability Assessment of EDWC Dam**

This would comprise the investigation of the present stability of the North Dam between Nancy Stopoff and Non-Pareil, and the East Dam between Flagstaff and Maduni Relief Sluice. This would be based on site investigations and laboratory testing described in the above section on site investigation. It would entail appropriate slope stability analyses and outline design and costing of remedial measures if required.

#### **Additional Flood Relief Assessment**

Dr Wardlaw [1] strongly recommended that an additional outlet structure should be provided on the EDWC to permit evacuation of the 10,000 year flood. Proper design of such a structure would need the development of the existing conservancy model to assess options.

An assessment of requirements for additional flood relief would require the relatively straightforward modification of the existing computational hydraulic model of the conservancy. This would use data from the hydrographic survey described above and would use the preliminary conservancy model developed by Dr Wardlaw in association with NDIB and local consultants. It is envisaged that the modified model would be pseudo-2 dimensional comprising the internal waterways modelled as channels interlinked with each other by storage cells which would represent low ground in the conservancy between the channels with water spilling into and out of the storage cells from the waterways and rainfall within the conservancy represented by inflows into the storage cells.

The hydraulic performance of the relief structures and boundary conditions have already been developed [1]. A model of the conservancy in its condition during the January 2005 floods would be developed from the initial model to calibrate the modified model.

The impact of the Emergency Works can then be modelled - rehabilitation of the Kofi and Cunha sluices and outfall channels and the clearing of waterways within the conservancy and an assessment can then be made whether further flood relief works are required to ensure the safety of the dam.

The flood modelling could be carried out independently of the design of the dam and any flood relief improvements arising from the modelling however it would be better if it were integrated into the design process as the development of designs will be an iterative process.

Relatively modest inputs are required to undertake this modelling and it can be undertaken by local engineers from NDIB and local consultants who have already been trained in hydraulic modelling during the emergency works in collaboration with Dr Wardlaw. Economies of scale could be achieved by combining this element of modelling with the proposed additional modelling of the Boerasirie Conservancy (Package Nr 11).

From this work outline designs and costs for any flood relief works could be developed. In conjunction with the other elements of the feasibility study it will then be possible to define the required crest level of the conservancy dam.

#### Supervision of the Surveys and Site Investigation

#### This would involve:

- Review the site investigation programme in terms of specification and scope of work and amend accordingly;
- Supervise the site investigation fieldwork and specify the required laboratory testing schedule;
- Supervise the topographic and bathymetric surveys.

# **Detailed Design and Tender Documents**

The scope, extent and cost of detailed design will depend on the findings of the feasibility study, in general it can be assumed to comprise:

- Finalise the detailed locations of the site investigation boreholes and any remaining topographic survey requirements, and then supervise them.
- Undertake detailed slope stability analyses for the new embankment based on the laboratory testing and design accordingly.
- Design strengthening works for lengths of the North and East dams (provisional).
- Design additional relief structure
- Prepare tender documents including drawings, specifications and bill of quantities. This will be 'provisional' work in the case of any strengthening of the North and East dams depending on the results of slope stability analyses.

Assuming the magnitude of construction works is of the order of G\$ 2,400 M (US \$12 M), such as a new dam and a relief structure, the cost of detailed design is likely to be of the order of G\$ 50 M (US\$ 250,000).

#### Package Nr 13: Design of Georgetown Urban Drainage Improvements

# **Background**

This package of Services provides the necessary strategy, designs and supervision to plan and implement the Georgetown Urban Drainage Improvement Works (Package 3).

The improvement Works Package is divided into Short, Medium and Long Term Works. The Short Term Works will require investigation and inspection of the Council Engineering Department's list of proposed works to confirm that works are the most urgent and that there is joined-up thinking in what is being rehabilitated to ensure that the benefits of carrying out the works are not negated by the neglection of other bottlenecks in the system. In a similar way the Medium Term requires the development of a coherent strategy of rehabilitation to ensure appropriate levels of rehabilitation throughout all levels of the system and in order to plan for overcoming the non-technical, sociopolitical problems associated with drainage in Georgetown. The Long Term Works require feasibility study to examine the options for expansion and improvement of the drainage system

#### Aims and Objectives of the Intervention

The aims of the intervention are twofold:

- for the Government of Guyana to be in a position to procure a strategic programme of rehabilitation works in Georgetown for the Short and medium Term
- to identify the most feasible option for long-term improvements of the Georgetown drainage system for strategic planning

The objectives of the intervention are:

- to have carried out sufficient inspection and survey of the drainage system to provide the data for development of a plan for short and medium term works
- to develop a well-thought through programme of short and medium term works
- to determine the feasibility of long-term improvements and identify the preferred option
- to prepare designs for rehabilitation of the drainage system in the short and medium term
- to prepare tender documents for the works identified
- to supervise the works to achieve the required standard of technical quality, programme and budgetary control

#### **Benefits of the Intervention**

The benefit of the intervention will arise from the sound technical assessment of drainage in Georgetown. Only by such assessment will it be possible for drainage rehabilitation to be prioritised and targeted at the highest need and greatest benefit. It will avoid the construction of unsuitable or inadequate works and avoid the waste of investment in works that are not needed or are of low priority.

This intervention is required to achieve the benefits of the Georgetown Urban Drainage Improvement Works (Package 3). The benefits of which are described in that Package.

#### **Scope of Services**

#### **Condition Inspection and Surveys**

The Masterplan [9] carried out a condition inspection of the drainage system. This should be updated using rapid appraisal techniques to determine the current state of the system with the primary objectives of confirming the location of bottlenecks, to confirm the layout and general hydraulics of the system and to identify constraints on rehabilitation e.g. location of squatters. The cost of this is estimated at G\$ 6 M (US\$ 30,000).

#### **Strategy for Short/Medium Term**

Using the data from the inspections a basic drainage assessment and design should be carried out to determine the available hydraulic capacity of the primary system post-rehabilitation. A strategy will then be developed for rehabilitating the system to its capacity with the assistance of the City Engineer's department. The strategy will focus on identifying rehabilitation priorities and ensuring that works "join-up" into a complete rehabilitation. The cost of this is estimated at G\$ 10 M (US\$ 50,000).

#### Feasibility Study for Long-Term Improvements

A feasibility study will be undertaken to determine the options for long-term improvements to the drainage system. This will focus on the areas known to experience the most severe flooding and those areas where drainage has not kept pace with urban expansion. The cost of this is estimated at G\$ 15 M (US\$ 75,000).

#### **Institutional Strengthening**

Disposal of solid waste into the drainage system is acknowledged to be a problem at a macro-drainage level and to some degree at main drainage level e.g. clogging of pump weed screens with plastic. The City Engineer's department has proposed a public education program. A budget of G\$ 15 M (US\$ 75,000) als provisionally been allowed for this and other similar measures, the details of which would be developed under the Strategy for the Short/Medium Term.

#### **Designs, Tender Documents and Supervision**

The scope, extent and cost of detailed design will depend to some extent on the Strategy for the Short/Medium Term. However the design work required is fairly well defined and is likely to include:

- design of drain cleaning
- design of drainage structures (culverts)
- designs for repairs and replacement of outfall sluices
- designs for rehabilitation of pump stations

The cost is estimated to be G\$ 15 M (\$ 75,000) for the design of short and medium term works, G\$ 56.5 M (US\$ 282,500) for the supervision of short and medium term works. A nominal amount of 10 % of the cost of the long term works has been allowed for the design and supervision of those works.

#### Package Nr 14: Regions 2 to 6 Drainage Rehabilitation Design & Supervision

# **Background**

This package of Services provides the necessary strategy, designs and supervision to plan and implement the Drainage Rehabilitation Works in Regions 2 to 6 (Packages 4 to 8).

The improvement Works Packages are divided into Short, Medium and Long Term Works. The Short Term Works will require investigation and inspection to review the high priority proposals put forward by RDC Engineers to confirm that works are the most urgent and that there is joined-up thinking in what is being rehabilitated to ensure that the benefits of carrying out the works are not negated by the neglection of other bottlenecks in the system. In a similar way the Medium Term requires the development of a coherent strategy focussing on drainage including settlement drainage to ensure appropriate levels of rehabilitation is carried out throughout all levels of the system. This needs to go beyond just looking at what infrastructure has deteriorated and requires rehabilitation to assessing long term needs and improvements to the system e.g. linking of façade trenches, increased use of cut-off drains upstream of settlements, outfall sluice and pump station constraints. This work will have a lot of synergies with the D&I Masterplan and the feasibility and detailed designs of the nine areas under the ASSP. However we believe it will be one of the most difficult elements of the services packages to complete adequately owing to the large areas of land involved and the complex drainage system in each village or area. Achieving a systematic and consistent approach based on sound engineering principles will be difficult.

Prior to the start of this package it is essential that the IRU in discussions with GoG and donors establish and agree the boundaries of this package in terms of which areas within the Regions are being considered, what drainage priorities there are e.g. settlement versus agricultural, and the extent to which drainage rehabilitation can be de-coupled from irrigation rehabilitation and agricultural development. Cross-over and co-ordination with the ASSP will be important.

# **Aims and Objectives**

The aim of the intervention is:

• for the Government of Guyana to be in a position to procure a strategic programme of rehabilitation works in Regions 2 to 6 for the Short and medium Term and into the Long Term

The objectives of the intervention are:

- to have carried out sufficient inspection and survey of the drainage system to provide the data for development of a strategy for short and medium term works
- to develop a well-thought through programme of short and medium term works
- to determine the feasibility of long-term improvements
- to prepare designs for rehabilitation of the drainage system in the short and medium term
- to prepare tender documents for the works identified

• to supervise the works to achieve the required standard of technical quality, programme and budgetary control

#### **Benefits of the Intervention**

The benefit of the intervention will arise from the sound technical assessment of drainage in the Regions. Only by such assessment will it be possible for drainage rehabilitation to be prioritised and targeted at the highest need and greatest benefit. It will avoid the construction of unsuitable or inadequate works and avoid the waste of investment in works that are not needed or are of low priority.

This intervention is required to achieve the benefits of the Drainage Improvement Works for Regions 2, 3, 4, 5, and 6 (Packages 4 to 8). The benefits of which are described in those Packages.

# **Scope of Works**

# **Condition Inspection and Initial data Collection**

The D&I Masterplan [11] carried out condition inspections of the drainage system. The designs for the nine areas for the ASSP contains detailed information on drainage rehabilitation needs. Regional Engineers have also put forward proposals for rehabilitation. These need to be collated, critically reviewed and inspected to confirm the scope of works, assess the need and to understand the current state of the system. The cost of this is estimated at G\$ 10 M (US\$ 50,000).

# **Strategy for Short/Medium Term**

Using the data from the inspections a basic drainage assessment and design should be carried out to determine the available hydraulic capacity of the system with the primary objectives of confirming the location of bottlenecks, to confirm the layout and general hydraulics of the system and to identify constraints on rehabilitation. A strategy will then be developed for rehabilitating the systems to target investment at greatest. The strategy will focus on identifying rehabilitation priorities and ensuring that works "join-up" into a complete rehabilitation. The cost of this is estimated at G\$ 50 M (US\$ 250,000).

#### **Designs, Tender Documents and Supervision**

The scope, extent and cost of detailed design will depend to some extent on the Strategy for the Short/Medium Term. However the design work required is fairly well defined and is likely to include:

- design of drain cleaning
- design of drainage structures (culverts)
- designs for repairs and replacement of outfall sluices
- designs for rehabilitation of pump stations

The cost is estimated to be G\$ 50 M (\$ 250,000) for the design of short and medium term works, G\$ 99 M (US\$ 495,000) for the supervision of short and medium term works. A nominal amount of 8 % of the cost of the long term works has been allowed for the design and supervision of those works.

# Package Nr 15: Equipment for Water Conservancy Monitoring and Management

#### **Background**

There is currently no rainfall monitoring within the catchments of either the East Demerara or Boerasirie Water Conservancies. Comparison of rainfall data between existing rainfall stations shows that even for the long duration rainfalls experienced in January 2005 rainfall can be very localised e.g. the 5 day rainfall at Timehri was only 42 % of the rainfall at Georgetown Botanical Gardens. Most of the gauging is along the coast with very sparse coverage of any inland areas such as the conservancy catchments. There is therefore a real need to have reliable rainfall information to give advance warning of flood risk. This information can be linked into better management of the water conservancies through the SEEC committee's work and the work on conservancy modelling to test out "what if" scenario's of different rainfall events. The need for such a flood warning and monitoring system was identified by the USACE during their visit [12].

In addition water level monitoring within the conservancies during floods is difficult and does not cover all locations where information is required. The feasibility should be assessed of installing and operating an automatic water level monitoring system which would be integrated with the rainfall monitoring system. This would give real time information on water levels in the conservancy for emergency response.

There will also be spin off benefits for better water management for irrigation.

#### Goods

Specifications for the rainfall monitoring network should be developed by the conservancy modellers, under Packages 11 and 12, in consultation with HYDROMET. The Goods should be procured by the IRU with HYDROMET being involved in specifying, commissioning and training. HYDROMET would be the ultimate end-user and owner providing an information service to the conservancy boards, NDIB and Guysuco.

The type of package envisaged is a set of four automatic weather stations (2 for each conservancy) with real time transmission of data. Suitable locations would need to be discussed and agreed. Rugged self-contained stations suited for remote locations without electricity supply or fixed communications are proposed. Communications would be by VHF/UHF radio system to HYDROMET offices in Georgetown, with mast extensions and possibly with an intermediate relay station to achieve "line of sight" between transmitter and receiver. The real time water level monitoring system envisaged is a set of 4 to 5 water level recorders in each conservancy. These would probably be robust pressure transducers housed within stilling wells with dataloggers linked to the VHF/UHF radio system to HYDROMET offices. The whole package would include training, software and hardware. The cost of the package including automatic water level monitoring is estimated at G\$ 16.6 M (US\$ 83,000).

# Appendix B Location Plans

Figure B.1 East Demerara Water Conservancy

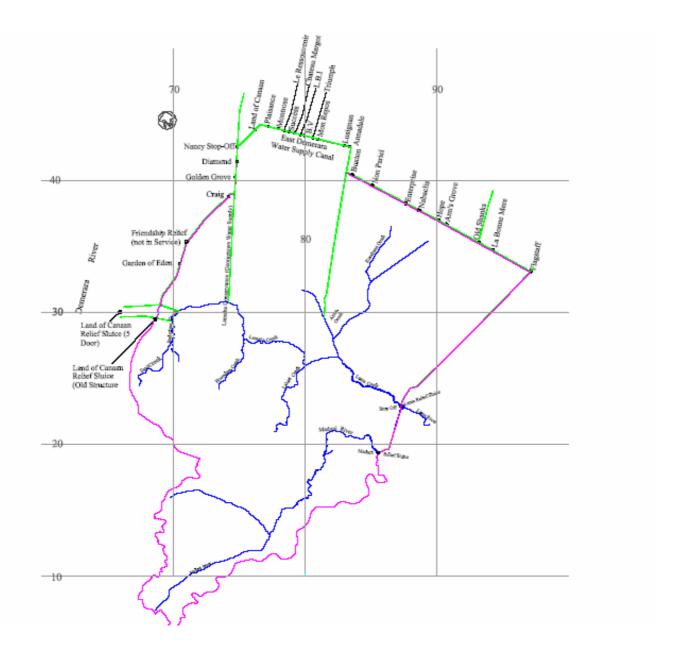


Figure B.1 Boerasirie conservancy

